

# Watershed Detail Project Report Preparation Application for WDC-PMKSY

Under Pradhan Mantri Krishi Sinchayee Yojana (WDC-PMKSY)
Department of Land Resources (DoLR)
Ministry of Rural Development, Govt. of India

# **Table of Contents**

1. General Information	/
1.1 System Overview	7
1.2 Salient features of WDC-PMKSY are as below:	7
1.3 Authorized Use Permission	8
2. System Summary	8
2.1 System Configuration	8
2.2 User Access Levels	8
3. Rights and responsibility of SLNA & PIA Level Users	9
3.1 Rights & Responsibility of SLNA	9
3.2 Rights & Responsibility of PIA	9
4. Getting Started	10
4.1 User Registration	10
4.2 Login	11
4.3Application Menu	11
4.4 Changing Password	12
4.5 Forgot Password	13
4.6 How to Change Application Language	14
4.7 Logout Application	14
5. How to Use Application at SLNA Level	15
5.1 Data Flow Diagram at SLNA Level	15
5.2 Master Data at SLNA Level	16
5.2.1. Define Watershed Project Details	16
5.2.2. Define Project wise Micro-Watershed Code	17
5.2.3. Authenticate PIA	18
5.2.4 Define PIA Wise Watershed Project Allocation	19
5.2.5 Define season wise Crops	20
5.2.6 Define Soil and Moisture Conservation Activities	21
5.2.7 Define Water Harvesting Activities	22
5.2.8 Define Vegetative Cover Activities	23
5.2.9 Define Livelihood Activities	24

# Watershed Detail Project Report Preparation Application for WDC-PMKSY

5.2.10 Define Micro-Enterprises and Production System Activities	25
5.2.11 Define Training Providing Institutes	26
5.2.12 Define Training Programs	27
5.2.13 Define Activity wise Unit Cost Norms	28
5.2.14 Define Training Program wise Unit Cost Norms	29
5.2.15 View Watershed Project wise Villages	30
5.2.16 View Village wise Micro-Watershed Code	30
5.2.17 View Component wise phasing of IWMP Funds	31
5.2.18 SLNA Profile	31
5.2.19 Define Block / Villages	32
6. How to Use Application at PIA Level	34
6.1 Data Flow Diagram at PIA level	34
6.2. Master Data at PIA Level	35
6.2.1. Define Watershed Project wise Villages	35
6.2.2 View Project Wise Micro-Watershed Code	36
6.2.3 Define Village Wise Micro-Watershed Code	36
6.2.4 Define Season Wise Crops	37
6.2.5 View Soil and Moisture Conservation Activities	38
6.2.6 View Water Harvesting Activities	39
6.2.7 View Vegetative cover Activities	39
6.2.8 Define Livelihood Activities	40
6.2.9 Define Micro-Enterprises and Production System Activities	41
6.2.10 View Training Providing Institutes	41
6.2.11 Define Name of Training Programs	42
6.2.12 View Component wise Phasing of IWMP Funds	43
6.2.13 View Activity wise Unit Cost Norms	43
6.2.14 View Training Program wise Unit Cost Norms	44
6.2.15 Define Village	44
6.4 DPR Chapter wise Data Entry	46
Chapter1. Introduction and General Description	46
Chapter 1.1 Ongoing Development Programmes in the Project Area	47
Chapter 1.2 Previous Watershed Programmes Implemented in the Project Area	47
Chapter 1.3 Climatic Conditions of Last Ten Years	48

# Watershed Detail Project Report Preparation Application for WDC-PMKSY

Chapter 1.4 Natural Calamities in the Project Area	49
Chapter 1.5 Details of Soil Erosion in the Project Area	49
Chapter 2 .Baseline Survey	51
Chapter 2.1 Demographic Information	51
Chapter 2.2 Household Information	52
Chapter 2.3 Migration Status	53
Chapter 2.4 Types of Area Covered Under the Project	54
Chapter 2.5 Area Production and Productivity of Crops	55
Chapter 2.6 Source Wise Present Irrigation Status	56
Chapter 2.7 Land Holding Pattern in the Project Area	57
Chapter 2.8 Village wise Livestock Population and Requirement of Fodder in Project Area	58
Chapter 2.9 Village wise Fodder Requirement and Availability	59
Chapter 2.10 Livelihood Pattern	60
Chapter 2.11 House Hold Facilities and Assets Available	61
Chapter 2.12 Details of Infrastructure in the Project Area	62
Chapter 3. Institution Building and Project Management	63
Chapter 3.2 Details of Staff at Project Implementing Agency	64
Chapter 3.3 Details of Watershed Development Team (WDT) in the Project Area	65
Chapter 3.5 Details of Project Fund Accounts of Watershed Committee	67
Chapter 3.6 Self Help Groups (SHGs) Details	67
Chapter 3.6A. Self Help Group Member (SHGs) Details	68
Chapter 3.7 User Groups (UG's) Details	69
Chapter 3.7A User Group Member (UG) Details	69
Chapter 3.8 Farmers Group (FG) Details	70
Chapter 3.8A Farmers Group Member (FG) Details	71
Chapter 4. Net Planning of Project Activities	72
Chapter 4.1 Baseline Data - Village wise Survey Numbers	72
Chapter 4.1A Baseline Data - Farmer wise Survey Numbers	73
Chapter 4.3 Details of Existing Soil Moisture Conservation and Water Harvesting Activities	74
Chapter 4.4 Details of Proposed Soil Moisture Conservation and Water Harvesting Activities	74
Chapter 4.5 Details of Vegetative Cover Activities	75
Chapter 4.6 Assetless Beneficiaries Identified for Livelihood Activities	76
Chapter 4.7 Details of Micro-enterprises and Production Systems	77

# Watershed Detail Project Report Preparation Application for WDC-PMKSY

Chapter 5.Project Planning and Action Plan	78
Chapter 5.1 Entry Point Activity	78
Chapter 5.2 Village wise Run-off Calculation	79
Chapter 5.3 Run-off Budgeting	79
Chapter 5.4 Soil & Moisture Conservation Activities	80
Chapter 5.5 Water Harvesting Activities	80
Chapter 5.6 Vegetative Cover Activities	81
Chapter 5.7 Livelihood Activities	81
Chapter 5.8 Micro-enterprises and Production Systems for Farmers	82
Chapter 5.9 Micro-enterprises and Production Systems for SHG	83
Chapter 6.Capacity Building Plan	84
Chapter 6.1 Capacity Building Activities	84
Chapter 6.2 Year Wise Training Program Conducted	85
Chapter 7.Phasing of Programme and Budgeting	86
Chapter 7.1 Village and Year Component wise Phasing of IWMP Funds (Amount in Lacs)	86
Chapter 7.1A Year and Treatment and Beneficiary wise planning of Watershed Activities	86
Chapter 7.2 Year and Treatment wise planning of Soil and Moisture Conservation Activities	87
Chapter 7.3 Year and Treatment wise Water Harvesting Activities	87
Chapter 7.4 Year and Treatment wise Vegetative Cover Activities	87
Chapter 7.5 Year and Treatment wise Livelihood Activities	88
Chapter 7.6 Year and Treatment wise Micro Enterprises and Production Activities	88
Chapter 7.7 Year and Treatment wise Capacity Building Activities	88
Chapter 8.Consolidation & Withdrawal Strategy	89
Chapter 8.1 Details of Rights Conferred in the CPRs of the Project Area	89
Chapter 8.2 Details of Activities in the CPRs of the Project Area	90
Chapter 9.Expected Project Outcomes	91
Chapter 9.1 Employment Generation	91
Chapter 9.2 Details of Seasonal Migration from Project Area: Expected Post-Project	92
Chapter 9.3 Details of Average Ground Water Status in the Project Area	92
Chapter 9.4 Details of Average Ground Water table Depth in the Project Areas	93
Chapter 9.5 Drinking Water Status	93
Chapter 9.6 Water Use Efficiency	94
Chapter 9.7 Kharip Crop-Area and Yield in the Project Areas	94

# Watershed Detail Project Report Preparation Application for WDC-PMKSY

Chapter 9.8 Rabi Crop-Area and Yield in the Project Areas	95
Chapter 9.9 Summer Season Crop-Area and Yield in the Project Areas	95
Chapter 9.10 Perennial Season Crop-Area and Yield in the Project Areas	96
Chapter 9.11 Changes in Area under Horticulture	96
Chapter 9.12 Change in Area under Fodder	97
Chapter 9.13 Change in Area under Fuel Wood	97
Chapter 9.14 Details of Livestock in the Project Area	98
Chapter 9.15 Change in Area under Forest/Vegetative Cover	99
Chapter 9.16 Backward-Forward Linkage	100
6.4 Download Report	101
6.4.1 DPR Report	101
6.5 Upload Data	102
6.5.1 Self Help Group (SHG) Data Upload	102
6.5.2 Self Help Group Member (SHG) Details	103
6.5.3 User Groups (UGs) Details	105
6.5.4 User Groups (UGs) Member Details	106
6.5.5 Farmers Group (FG) Details	107
6.5.6 Farmers Group (FG) Member Details	108
6.5.7 Baseline Data - Farmer wise Survey Number	110
6.5.8 Upload Adhar Card Number	111
7. Annexure-I List of Acronyms & Abbreviation	113

#### Watershed Detail Project Report Preparation Application for WDC-PMKSY

Under Pradhan Mantri Krishi Sinchayee Yojana (WDC-PMKSY)

Department of Land Resources (DoLR)

Ministry of Rural Development, Govt. of India

#### 1. General Information

### 1.1 System Overview

The eDPR application is used to prepare Detailed Project Reports for WDC-PMKSY projects where as the Estimation Software is used for preparing village and structure wise detailed estimates of watershed structures. These applications will reduce duplication of time and effort in data collection and automate a number of steps in preparation of DPR while ensuring uniform output. The applications will further facilitate quality technical inputs in planning of watershed projects.

Prime Minister Krishi Sinchayee Yojna (Watershed Development Component) (WDC-PMKSY) is a modified programme of erstwhile Drought Prone Areas Programme (DPAP), Desert Development Programme (DDP) and Integrated Wastelands Development Programme (IWDP) of the Department of Land Resources. This consolidation is for optimum use of resources, sustainable outcomes and integrated planning. The scheme was launched during 2009-10. The programme is being implemented as per Common Guidelines for Watershed Development Projects 2008. The main objectives of the WDC-PMKSY are to restore the ecological balance by harnessing, conserving and developing degraded natural resources such as soil, vegetative cover and water. The outcomes are prevention of soil erosion, regeneration of natural vegetation, rain water harvesting and recharging of the ground water table. This enables multi-cropping and the introduction of diverse agro-based activities, which help to provide sustainable livelihoods to the people residing in the watershed area.

#### 1.2 Salient features of WDC-PMKSY are as below:

- a. Setting up of Dedicated Institutions with multi-disciplinary experts at State level State Level Nodal Agency (SLNA), District level Watershed Cell cum Data Centre (WCDC), Project level Project Implementing Agency (PIA) and Village level Watershed Committee (WC).
- b. Cluster Approach in selection and preparation of projects: Average size of project about 5,000 ha.
- c. Enhanced Cost Norms from Rs. 6000 per ha. to Rs.12,000/ha. in plains; Rs.15,000/ ha in difficult/hilly areas
- d. The funding pattern between Centre and State in the erstwhile IWMP was 90:10. The funding pattern under Watershed Development Component of PMKSY is 60:40 between Centre and the States for all the States except North-Eastern States and Hill States (J&K, H.P & Uttarakhand). For the North-Eastern States and Hill States (J&K, H.P & Uttarakhand) the funding pattern between Centre and the States is 90:10. For Union Territories, the scheme will be funded 100 percent by the Central Government.
- e. Release of central assistance in three installments (20%, 50% & 30%) instead of five installments.
- f. Flexibility in the project period i.e. 4 to 7 years
- g. Scientific planning of the projects by using IT, remote sensing techniques, GIS facilities for planning and monitoring & evaluation
- h. Earmarking of project funds for DPR preparation (1%), Entry point activities (4%), Capacity building (5%), Monitoring (1%) and Evaluation (1%).
- Introduction of new livelihood component with earmarking of project fund under Watershed Projects i.e. 9% of project fund for livelihoods for assetless people and 10% for production system & micro-enterprises.
- j. Delegation of power of sanction of projects to States.

# Watershed Detail Project Report Preparation Application for WDC-PMKSY

Under Pradhan Mantri Krishi Sinchayee Yojana (WDC-PMKSY)

Department of Land Resources (DoLR)

Ministry of Rural Development, Govt. of India

#### 1.3 Authorized Use Permission

Unauthorized usage of the system and making unauthorized copies of data, software, reports, and documents or by any other means should be prohibited. If want to use or copy any data, permissions need to be obtained or should be notified to C-GARD, NIRD & PR Hyderabad. Only authenticated user can login to system.

# 2. System Summary

#### 2.1 System Configuration

- 1. Internet Connection (preferred Broadband internet)
- 2. Windows XP operating system (recommends XP onwards)
- 3. Minimum 1.7 GHz Processor and above
- 4. Minimum 1 GB RAM and above
- 5. Minimum 2 GB Free Space on your Hard Disk
- 6. Web Browser Mozilla Firefox Version 23.0 & above

#### 2.2 User Access Levels

1. There are mainly 4 functional user levels as follows:

User Access Levels						
User Level	User Type	User Office	User Name			
Central	Pre- Define	DoLR (Department of Land and Resources), MoRD, Govt. of India	DirectorDoLR			
State	Pre- Define	State Level Nodal Agency	SLNA (State Name)			
District	Pre- Define	Watershed Cell cum Data Centre	WCDC (District Name)			
PIA	After Authenticate PIA	Project Implementing Agency	PIA			

#### Watershed Detail Project Report Preparation Application for WDC-PMKSY

Under Pradhan Mantri Krishi Sinchayee Yojana (WDC-PMKSY)

Department of Land Resources (DoLR)

Ministry of Rural Development, Govt. of India

# 3. Rights and responsibility of SLNA & PIA Level Users

### 3.1 Rights & Responsibility of SLNA

- 1. Define Watershed Project Details
- 2. Define Project Wise Micro-Watershed Code
- 3. Authenticate PIA
- 4. Define PIA wise Watershed Project Allocation
- 5. Define Season Wise Crops
- 6. Define Soil and Moisture Conservation Activities
- 7. Define Water Harvesting Activities
- 8. Define Vegetative Cover Activities
- 9. Define Livelihood Activities
- 10. Define Micro-Enterprises and Production Systems
- 11. Define Training Providing Institutes
- 12. Define Training Programs
- 13. Define Activity Wise Unit Cost Norms
- 14. Define Training Program wise Unit Cost Norms
- 15. View Watershed Project wise Villages
- 16. View Village wise Micro-Watershed Code
- 17. Component Wise Phasing of IWMP Funds
- 18. SLNA Profile
- 19. Define Block / Villages

#### 3.2 Rights & Responsibility of PIA

- 1. Define Watershed Project wise Villages
- 2. View Project Wise Micro-Watershed Code
- 3. Define Village Wise Micro-Watershed Code
- 4. Define Season Wise Crops
- 5. View Soil and Moisture Conservation Activities
- 6. View Water Harvesting Activities
- 7. View Vegetative cover Activities
- 8. Define Livelihood Activities
- 9. Define Micro-Enterprises and Production System Activities
- 10. View Training Providing Institutes
- 11. Define Name of Training Programs
- 12. View Component wise Phasing of IWMP Funds
- 13. View Activity wise Unit Cost Norm
- 14. View Training Program wise Unit Cost Norms
- 15. Define Villages

# Watershed Detail Project Report Preparation Application for WDC-PMKSY

Under Pradhan Mantri Krishi Sinchayee Yojana (WDC-PMKSY)

Department of Land Resources (DoLR)

Ministry of Rural Development, Govt. of India

# 4. Getting Started

# 4.1 User Registration

This is a public domain page. Any Project Implementation Agency (PIA) can register here with the help of this. After successful registration user will be authenticated before user should login & informed by email.

# **User Registration**

PIA/Organization Name		•
Organization Type	- Select -	•
Contact Officer Name		•
Contact Officer Designation		
Office Address		
Office Telephone Number		
Fax Number		
Contact Officer Mobile Number		•
Official Email Id		
State	- Select -	
District		*
Block		*
Username		*
Password		
Confirm Password		•
	Submit	
<ol><li>Please contact your state SLNA pe</li></ol>	onfirmation by e-mail and then only use	

# e-DPR

Digital Solution for Watershed Development

#### Watershed Detail Project Report Preparation Application for WDC-PMKSY

Under Pradhan Mantri Krishi Sinchayee Yojana (WDC-PMKSY)

Department of Land Resources (DoLR)

Ministry of Rural Development, Govt. of India

#### 4.2 Login

# 1. PIA Login

- 1. The PIA user can log in to the application only after SLNA Authenticates the registered PIAs and sent the authenticated user name and passwords on their valid email ID.
- 2. Login to the application with valid Username and Password.

# 2. SLNA Login

- 1. Login to the application with predefined valid Username and Password.
- 2. SLNA Authenticate the registered PIA User.
- 3. Define and update Master data required for DPR and work estimate in the application.

# 4.3 Application Menu

There are various menus provided for different user login with respect to their roles and function in the application.

#### PIA User Menu

- 1. Master Data
- 2. Schedule of Rate
- 3. DPR Entry
- 4. Work Estimation
- 5. DPR Reports
- 6. Work Estimation Reports
- 7. Upload Data

#### SLNA User Menu

- 1. Master Data
- 2. Schedule of Rate
- 3. DPR Reports
- 4. Work Estimation Reports

# Watershed Detail Project Report Preparation Application for WDC-PMKSY

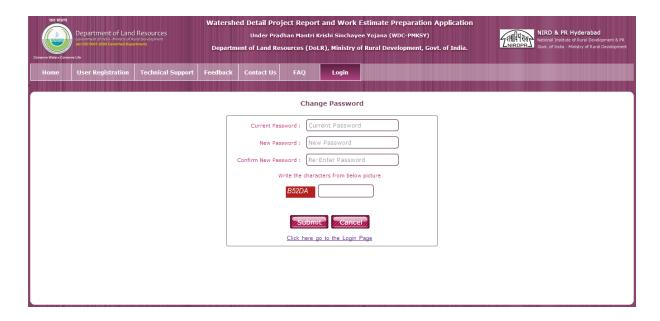
Under Pradhan Mantri Krishi Sinchayee Yojana (WDC-PMKSY)

Department of Land Resources (DoLR)

Ministry of Rural Development, Govt. of India

### 4.4 Changing Password

If you want to change password, you can change anytime by simply login to application and click on link change password on upper right corner of Screen.



Once click on the Change Password link Change Password page gets displayed. On this page user will get the option to change the password

### To Change the Password

- 1. Current Password
- 2. New Password
- 3. Confirm New Password
- 4. Insert the Captcha code into text box
- 5. Click on 'Submit' button to change the password
- 6. OR Click on 'Cancel' button
- 6. OR If PIA wants to go to login page PIA needs to click on the "Click Here to go Back Login Page"

# Watershed Detail Project Report Preparation Application for WDC-PMKSY

Under Pradhan Mantri Krishi Sinchayee Yojana (WDC-PMKSY)

Department of Land Resources (DoLR)

Ministry of Rural Development, Govt. of India

# 4.5 Forgot Password

If you forgot password your password, then to recover it click Forgot password link on the login page under the Login button.

User Login	Î
Username : Username	
Password : Password	
Write the characters from below picture	
YSDA6	
Login	
Forgot Password Click Here	

# Forgot Password



- 1. Click on the forgot password Click Here link
- 2. Forgot password page is getting displayed
- 3. Enter valid User Name
- 4. Enter valid Email Id
- 5. Insert the Captcha code into text box
- 6. Click on 'Submit' button to receive the password through email.

# Watershed Detail Project Report Preparation Application for WDC-PMKSY

Under Pradhan Mantri Krishi Sinchayee Yojana (WDC-PMKSY)

Department of Land Resources (DoLR)

Ministry of Rural Development, Govt. of India

# 4.6 How to Change Application Language

To change the language of application at any time you just login to application click on link English on upper right corner of Screen. By default the language of application is set to English.



#### 4.7 Logout Application

To Exit from application any time you just login to application click on link 'Logout' on upper right corner of Screen.



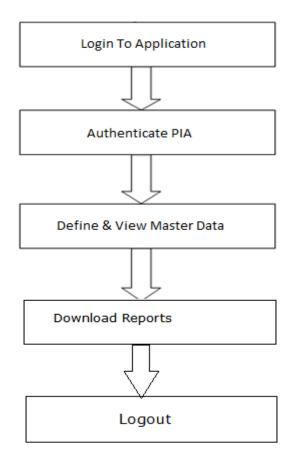
Under Pradhan Mantri Krishi Sinchayee Yojana (WDC-PMKSY)

Department of Land Resources (DoLR)

Ministry of Rural Development, Govt. of India

# 5. How to Use Application at SLNA Level

# 5.1 Data Flow Diagram at SLNA Level



#### Watershed Detail Project Report Preparation Application for WDC-PMKSY

Under Pradhan Mantri Krishi Sinchayee Yojana (WDC-PMKSY)

Department of Land Resources (DoLR)

Ministry of Rural Development, Govt. of India

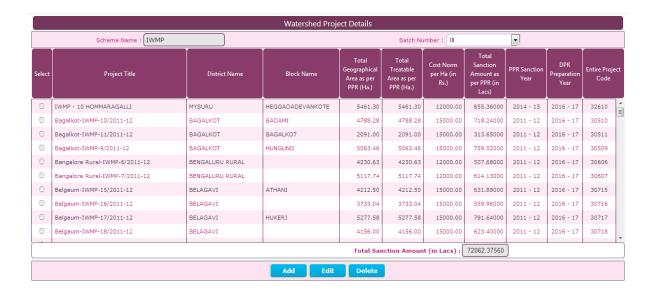
#### 5.2 Master Data at SLNA Level

Login with valid username and password. Click on 'Master Data' Menu. In this SLNA will get different option these are:

- 1. Define Watershed Project Details
- 2. Define Project Wise Micro-Watershed Code
- 3. Authenticate PIA
- 4. Define PIA wise Watershed Project Allocation
- 5. Define Season Wise Crops
- 6. Define Soil and Moisture Conservation Activities
- 7. Define Water Harvesting Activities
- 8. Define Vegetative Cover Activities
- 9. Define Livelihood Activities
- 10. Define Micro-Enterprises and Production Systems
- 11. Define Training Providing Institutes
- 12. Define Training Programs
- 13. Define Activity Wise Unit Cost Norms
- 14. Define Training Program wise Unit Cost Norms
- 15. View Watershed Project wise Villages
- 16. View Village wise Micro-Watershed Code
- 17. Component Wise Phasing of IWMP Funds
- 18. SLNA Profile
- 19. Define Block / Villages

Click on Particular Master Data Name Button relevant page will get displayed

#### 5.2.1. Define Watershed Project Details



# Watershed Detail Project Report Preparation Application for WDC-PMKSY

Under Pradhan Mantri Krishi Sinchayee Yojana (WDC-PMKSY)

Department of Land Resources (DoLR)

Ministry of Rural Development, Govt. of India

#### **❖** Add New Watershed Project Details

- 1. Select Batch Number
- 2. Click on 'ADD' button
- 3. Fill information in all Mandatory (Compulsory) Fields in the ADD window
- 4. Click on 'Save' button

#### Edit/Update already saved watershed project details

- 1. Select Batch Number from Dropdown.
- 2. Select record you want to Edit / Update
- 3. Click 'Edit' button. Record open in EDIT window
- 4. Make changes
- 5. Click on 'Update' button to save changes

# Delete already saved watershed project details

- 1. Select Batch Number
- 2. Select Project Title you want to Delete
- 3. Click on 'Delete' button
- 4. Click on "Yes" to confirm your action

#### 5.2.2. Define Project wise Micro-Watershed Code



### Add new Project wise Micro-Watershed Code

#### Watershed Detail Project Report Preparation Application for WDC-PMKSY

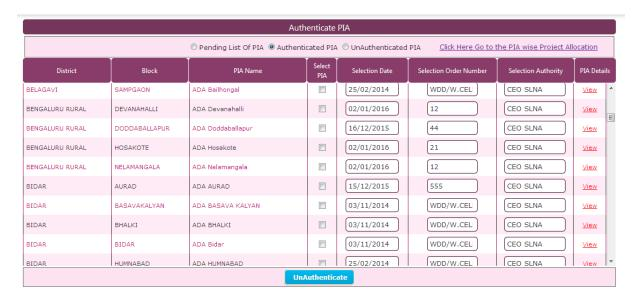
Under Pradhan Mantri Krishi Sinchayee Yojana (WDC-PMKSY)

Department of Land Resources (DoLR)

Ministry of Rural Development, Govt. of India

- 1. Select Batch Number
- 2. Select Project Title
- 3. Click on 'ADD' button
- 4. Fill information in all Mandatory (Compulsory) Fields in the ADD window
- 5. Click on 'Save' button
- Edit/Update already saved Project wise Micro-Watershed Code
- 1. Select Batch Number & Project Title from Dropdown.
- 2. Select record you want to Edit / Update
- 3. Click 'Edit' button. Record open in popup window
- 4. Make changes
- 5. Click on 'Update' button to save changes
- Delete already saved Project wise Micro-Watershed Code
- 1. Select Batch Number & Project Title from Dropdown.
- 2. Select Micro-Watershed Code you want to Remove/Delete
- 3. Click on 'Delete' button
- 4. Click on "Yes" to confirm your action

### 5.2.3. Authenticate PIA



#### Authenticate New PIA

- 1. Check (Click) on select PIA you want to Authenticate from pending list of PIAs
- 2. Select Selection date

#### Watershed Detail Project Report Preparation Application for WDC-PMKSY

Under Pradhan Mantri Krishi Sinchayee Yojana (WDC-PMKSY)

Department of Land Resources (DoLR)

Ministry of Rural Development, Govt. of India

- 3. Enter Selection order Number. if not entered user won't be able to proceed
- 4. Enter Selection Authority. if not entered user won't be able to proceed
- 5. Click on 'Authenticate' button

#### Un-Authenticate New PIA

- 1. Check (Click) on select PIA you want to Authenticate from pending list of PIAs
- 2. Select Selection date
- 3. Enter Selection order Number. if not entered user won't be able to proceed
- 4. Enter Selection Authority. if not entered user won't be able to proceed
- 5. Click on 'Un-authenticate' button

#### Authenticate already Un-authenticated PIA

- 1. Check (Click) on select PIA you want to Authenticate from Un-authenticated list of PIAs
- 2. Select Selection date
- 3. Enter Selection order Number. if not entered user won't be able to proceed
- 4. Enter Selection Authority. if not entered user won't be able to proceed
- 5. Click on 'Authenticate' button

#### Un-Authenticate already Authenticate PIA

- 1. Check (Click) on select PIA you want to Un-Authenticate from Authenticated list of PIAs
- 2. Select Selection date
- 3. Enter Selection order Number. if not entered user won't be able to proceed
- 4. Enter Selection Authority. if not entered user won't be able to proceed
- 5. Click on 'Un-authenticate' button

#### 5.2.4 Define PIA Wise Watershed Project Allocation



#### Watershed Detail Project Report Preparation Application for WDC-PMKSY

Under Pradhan Mantri Krishi Sinchayee Yojana (WDC-PMKSY)

Department of Land Resources (DoLR)

Ministry of Rural Development, Govt. of India

#### Allocate Watershed Projects to PIA

- 1. Select PIA name
- 2. Select Batch number
- 3. Select micro-watershed code from watershed projects list
- 4. Click on 'ADD>>' to add watershed projects
- 5. Click on 'Save' button

#### Relocate Watershed Projects to PIA

- 1. Select PIA name
- 2. Select Batch number
- 3. Select micro-watershed code from PIA wise watershed projects list
- 4. Click on '<<' to Remove watershed projects
- 5. Click on 'Save' button

#### 5.2.5 Define season wise Crops



SLNA has to enter the list of season wise all crops present in the state so that all the PIAs will get the access of all crops and they will enter crop wise area and production present in the respective village.

# Add new Season wise Crop

- 1. Click on 'ADD' button
- 2. Fill information in all Mandatory (Compulsory) Fields in popup window
- 3. Click on 'Save' button
- Edit/Update already saved Season wise Crop

# Watershed Detail Project Report Preparation Application for WDC-PMKSY

Under Pradhan Mantri Krishi Sinchayee Yojana (WDC-PMKSY)

Department of Land Resources (DoLR)

Ministry of Rural Development, Govt. of India

- 1. Select Crop Name
- 2. Click on 'Edit' button to open the record for Editing.
- 3. Make changes
- 4. Click on 'Update' button to save changes
- Delete already saved Season wise Crop
- 1. Select Crop Name
- 2. Click on 'Delete' button
- 3. Click on "Yes" to confirm your action

#### 5.2.6 Define Soil and Moisture Conservation Activities

	Soil and Moisture Conservation Activities						
Select	Activity Name	Activity Unit	Work Code	•			
0	Bench Terracing	Ha	KR_SMC_027	^			
0	Boulder Bund	М	KR_SMC_004				
0	Boulder Check	М	KR_SMC_017				
$\Theta$	Boulder Flumes	Nos.	KR_SMC_015				
0	Boulder Waste Weir	RMT	KR_SMC_024				
$\Theta$	Bunding (CB/SEB)	RMT	KR_SMC_001				
0	Channel Weir	Nos.	KR_SMC_034				
0	Contour Staggard Trenches	Ha	KR_SMC_028				
0	Contour Trenches	Ha	KR_SMC_007				
0	Diversion Channel	CuM	KR_SMC_009				
0	Gabion Rubble Check	М	KR_SMC_031				
0	Graded Bund	RMT	KR_SMC_026				
0	Grass waste weir	RMT	KR_SMC_025	+			
	Add Edit	Delete					

SLNA has to define and enter the name of soil and water conservation activities and their unit generally taken in their states. Please note that whatever the activities entered by the SLNA only visible to the PIAs.

#### Add new Soil and Moisture Conservation Activities

- 1. Click on 'ADD' button
- 2. Fill information in all Mandatory (Compulsory) Fields in ADD window
- 3. Click on 'Save' button
- Edit/Update already saved Soil and Moisture Conservation Activities
- 1. Select Activity Name

# Watershed Detail Project Report Preparation Application for WDC-PMKSY

Under Pradhan Mantri Krishi Sinchayee Yojana (WDC-PMKSY)

Department of Land Resources (DoLR)

Ministry of Rural Development, Govt. of India

- 2. Click on 'Edit' button to open the record for Editing.
- 3. Make changes
- 4. Click on 'Update' button to save changes.
- Delete already saved Soil and Moisture Conservation Activities
- 1. Select Activity Name
- 2. Click on 'Delete' Button.
- 3. Click on "Yes" to confirm your action

#### 5.2.7 Define Water Harvesting Activities

Water Harvesting/Extracting Activities							
Select	Activity Name	Activity Unit	Run-off Stored (TCM/Unit)	Work Code	•		
0	Check Dam COF - Solid Apron Type	Nos.	3.400	KR_WHA_015	_		
$\odot$	Check Dam COF - Stilling Apron type	Nos.	3.400	KR_WHA_021			
$\odot$	Check Dam Sloping Apron type(Wedge Shape)	Nos.	3.400	KR_WHA_020			
$\Theta$	Dug Out Pond	Nos.	0.560	KR_WHA_003			
$\odot$	Farm Pond	Nos.	0.765	KR_WHA_001	=		
$\Theta$	Farm Pond -KBY	Nos.	0.000	KR_WHA_022			
$\odot$	Loose Rock Ravine Reclamation	Nos.	0.000	KR_WHA_016			
$\Theta$	Loose Rock Ravine Reclamation Structure- LRRS/RFD	Nos.	0.000	KR_WHA_017	L		
$\odot$	Mini Percolation Tank	Nos.	1.250	KR_WHA_006			
$\Theta$	Nala Bund	Nos.	4.500	KR_WHA_008			
$\odot$	Percolation Tank	Nos.	0.000	KR_WHA_018			
$\odot$	Recharge Pit-Sand Filter	Nos.	0.000	KR_WHA_013	-		
0	Recharge Pit-Sand Filter	Nos.	0.000	KR_WHA_01	3		

SLNA has to define and enter the name of Water Harvesting activities and their unit generally taken in their states. Please note that whatever the activities entered by the SLNA only visible to the PIAs.

#### Add new Water Harvesting Activities

- 1. Click on 'ADD' button
- 2. Fill information in all Mandatory (Compulsory) Fields in ADD window
- 3. Click on 'Save' button
- Edit/Update already saved Water Harvesting Activities
- 1. Select Activity Name
- 2. Click on 'Edit' button to open the record for Editing.
- 3. Make changes
- 4. Click on 'Update' button to save changes.
- Delete already saved Water Harvesting Activities

#### Watershed Detail Project Report Preparation Application for WDC-PMKSY

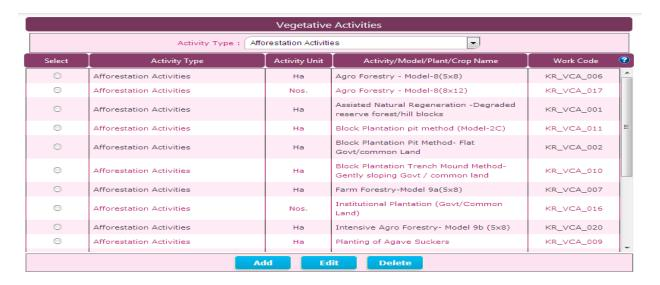
Under Pradhan Mantri Krishi Sinchayee Yojana (WDC-PMKSY)

Department of Land Resources (DoLR)

Ministry of Rural Development, Govt. of India

- 1. Select Activity Name
- 2. Click on 'Delete' button
- 3. Click on "Yes" to confirm your action

#### **5.2.8 Define Vegetative Cover Activities**



SLNA has to define and enter the name of Afforestation, Horticulture activities and their unit generally taken in their states. Please note that whatever the activities entered by the SLNA only visible to the PIAs

- Add new Vegetative Cover Activities
- 1. Select Activity Type
- 2. Click on 'ADD' button
- 3. Fill information in all Mandatory (Compulsory) Fields in ADD window
- 4. Click on 'Save' button
- Edit/Update already saved Vegetative Cover Activities
- 1. Select Activity Type
- 2. Select Activity Name
- 3. Click on 'Edit' button to open the record for Edit.
- 4. Make changes
- 5. Click on 'Update' button to save changes
- Delete already saved Vegetative Cover Activities
- 1. Select Activity Type
- 2. Select Activity Name
- 3. Click on 'Delete' button

#### Watershed Detail Project Report Preparation Application for WDC-PMKSY

Under Pradhan Mantri Krishi Sinchayee Yojana (WDC-PMKSY)

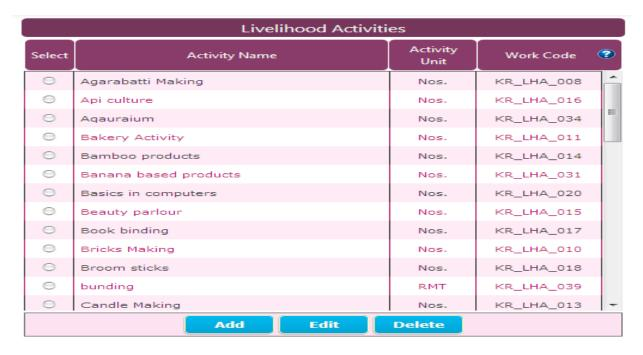
Department of Land Resources (DoLR)

Ministry of Rural Development, Govt. of India

4. Click on "Yes" to confirm your action

#### 5.2.9 Define Livelihood Activities

SLNA has to define and enter the name of Livelihood activities and their unit generally taken in their states. Please note that whatever the activities entered by the SLNA only visible to the PIAs



#### Add new Livelihood Activities

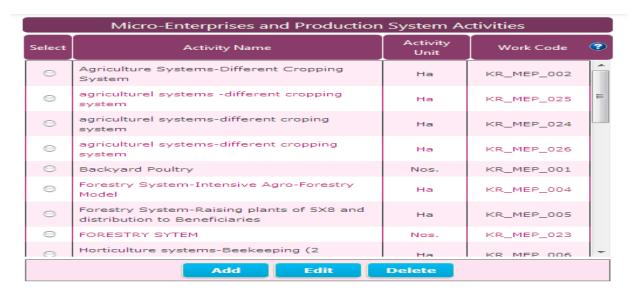
- 1. Click on 'ADD'
- 2. Fill information in all Mandatory (Compulsory) Fields in popup window
- 3. Click on 'Save'
- Edit/Update already saved Livelihood Activities
- 1. Select Activity Name
- 2. Click on 'Edit' button to open the record for Editing.
- 3. Make changes
- 4. Click on 'Update' button to save changes
- Delete already saved Livelihood Activities
- 1. Select Activity Name
- 2. Click on 'Delete' button
- 3. Click on "Yes" to confirm your action

Under Pradhan Mantri Krishi Sinchayee Yojana (WDC-PMKSY)

Department of Land Resources (DoLR)

Ministry of Rural Development, Govt. of India

### 5.2.10 Define Micro-Enterprises and Production System Activities



SLNA has to define and enter the name of Micro-Enterprises and Production System Activities and their unit generally taken in their states. Please note that whatever the activities entered by the SLNA only visible to the PIAs

# \* Add new Micro-Enterprises and Production System Activities

- 1. Click on 'ADD'
- 2. Fill information in all Mandatory (Compulsory) Fields in popup window
- 3. Click on 'Save'

#### Edit/Update already saved Micro-Enterprises and Production System Activities

- 1. Select Activity Name
- 2. Click on 'Edit' button to open the record for Editing.
- 3. Make changes
- 4. Click on 'Update' button to save changes

### Delete already saved Micro-Enterprises and Production System Activities

- 1. Select Activity Name
- 2. Click on 'Delete' button
- 3. Click on "Yes" to confirm your action

# Watershed Detail Project Report Preparation Application for WDC-PMKSY

Under Pradhan Mantri Krishi Sinchayee Yojana (WDC-PMKSY)

Department of Land Resources (DoLR)

Ministry of Rural Development, Govt. of India

# **5.2.11 Define Training Providing Institutes**

	Training Providing Institutes							
Select	Select Type of Institute Name of Institute Area of Specialzation							
0	State Govt. Dept.	Capacity Building, Agriculture, Horticulture, Animal Husbandry, Water conservation, Livelihoods, Entrepreneurship Development, Others						
	Add Edit Delete							

SLNA has to define and enter the name of Training Providing Institutes and their expertise which is required for capacity building plan in the project area. Please note that whatever the Training Providing Institutes names are entered by the SLNA only visible to the PIAs

#### Add new Training Providing Institutes

- 1. Click on 'ADD'
- 2. Fill information in all Mandatory (Compulsory) Fields in the Popup window
- 3. Click on 'Save'

# Edit/Update already saved Training Providing Institutes

- 1. Select Training Institute Name
- 2. Click on 'Edit' button to open the record for Editing.
- 3. Make changes
- 4. Click on 'Update' button to save changes

# **❖** Delete already saved Training Providing Institutes

- 1. Select Training Institute Name
- 2. Click on 'Delete' button
- 3. Click on "Yes" to confirm your action

Under Pradhan Mantri Krishi Sinchayee Yojana (WDC-PMKSY)

Department of Land Resources (DoLR)

Ministry of Rural Development, Govt. of India

### **5.2.12 Define Training Programs**



SLNA has to define and enter the name of different Training programs which is proposed for capacity building plan in the project area and also mention the program wise training duration in days. Please note that whatever the Training programs are entered by the SLNA only visible to the PIAs

#### Add new Training Programs

- 1. Click on 'ADD'
- 2. Fill information in all Mandatory (Compulsory) Fields in the Popup window
- 3. Click on 'Save'

# Edit/Update already saved Training Programs

- 1. Select Training Program Name
- 2. Click on 'Edit' button to open the record for Editing.
- 3. Make changes
- 4. Click on 'Update' button to save changes

#### Delete already saved Training Programs

- 1. Select Training Program Name
- 2. Click on 'Delete' button
- 3. Click on "Yes" to confirm your action

Under Pradhan Mantri Krishi Sinchayee Yojana (WDC-PMKSY)

Department of Land Resources (DoLR)

Ministry of Rural Development, Govt. of India

### **5.2.13** Define Activity wise Unit Cost Norms



SLNA has to enter year wise soil moisture conservation, water harvesting, vegetative cover, livelihood and Micro-Enterprises and Production System Activities authenticated unit cost norms, which is required for DPR preparation and work estimate preparation. Please note that if these activity wise cost norms are not present in the application, then DPR cost will not arrive.

Karnataka SLNA has to enter unit cost norm for all activities are activity wise excluding livelihood activity is Group wise.

West Bengal SLNA has to enter unit cost norm for all activities are district wise excluding livelihood activity is state wise.

Maharashtra SLNA has to enter unit cost norm for soil moisture conservation, water harvesting, vegetative cover are activity wise , Livelihood is Group wise and Micro-Enterprises and Production System Activities is district wise.

#### Save Activity wise Unit Cost Norms

- 1. Select year
- 2. Select Activity type
- 3. Enter letter reference number
- 4. Enter letter reference date
- 5. Select Activity Name
- 6. Enter unit cost Norm in Rupees

#### Clear already saved Activity wise Unit Cost Norms

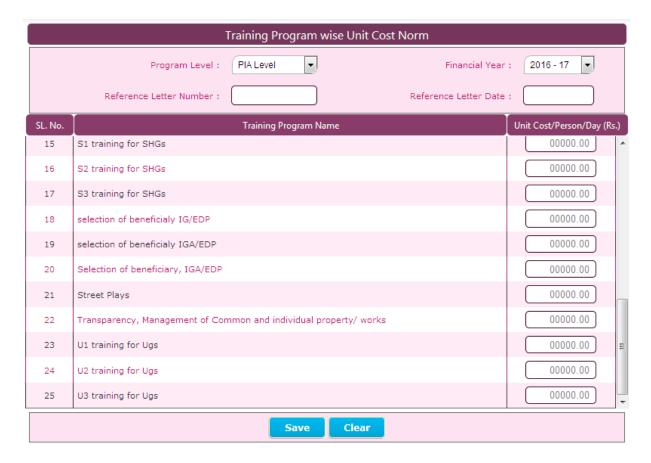
1. Click on clear to clear all records

Under Pradhan Mantri Krishi Sinchayee Yojana (WDC-PMKSY)

Department of Land Resources (DoLR)

Ministry of Rural Development, Govt. of India

### 5.2.14 Define Training Program wise Unit Cost Norms



SLNA has to enter year training program wise unit cost norms per day per person in rupees, which is required for the capacity building plan. Please note that if these program wise cost norms are not present in the application, then capacity building plan cost will not arrive.

#### Add new Training Program Unit Cost Norms

- 1. Select year
- 2. Enter order reference number
- 3. Enter order reference date
- 4. Enter unit cost Norm

#### Clear already saved Activity wise Unit Cost Norms


1. Click on clear to clear all record

Under Pradhan Mantri Krishi Sinchayee Yojana (WDC-PMKSY)

Department of Land Resources (DoLR)

Ministry of Rural Development, Govt. of India

# 5.2.15 View Watershed Project wise Villages



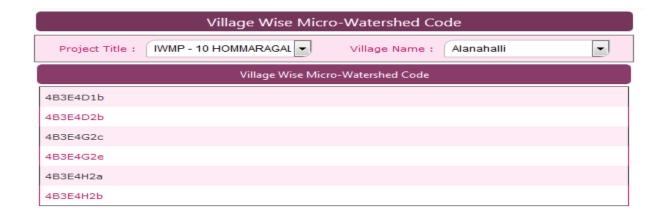
SLNA can view the list of villages present in the selected watershed project, which is entered by the respective PIAs.

Note: - SLNA User Only View this Form and Cannot Add, Update/Edit or Delete Data from this form

# 5.2.16 View Village wise Micro-Watershed Code

SLNA can view the list of village wise Micro-Watershed Code present in the selected watershed project, which is entered by the respective PIAs.

Note: - SLNA User Only View this Form and Cannot Add, Update/Edit or Delete Data from this form



Under Pradhan Mantri Krishi Sinchayee Yojana (WDC-PMKSY)

Department of Land Resources (DoLR)

Ministry of Rural Development, Govt. of India

# 5.2.17 View Component wise phasing of IWMP Funds

This form has the component wise phasing of IWMP Funds defined by DoLR, Govt of India.

Note: - SLNA User Only View this Form and Cannot Add, Update/Edit or Delete Data from this form

Componentwise Phasing of IWMP Funds						
Name of Component	First Year	Second Year	Third Year	Fourth Year	Fifth Year	Total Percentage
Administrative Cost	2.00	2.00	2.00	2.00	2.00	10.00
Monitoring		0.25	0.25	0.25	0.25	1.00
Evaluation		0.30		0.30	0.40	1.00
E.P.A.	4.00					4.00
Capacity Building	3.00	1.00	1.00			5.00
D.P.R. Preparation	1.00					1.00
Livelihood Activities			4.50	4.50		9.00
Microenterprises & Production System			5.00	5.00		10.00
Consolidation Phase				1.00	2.00	3.00
Watershed Development Work		6.45	19.60	19.60	10.35	56.00
Total :	10.00	10.00	32.35	32.65	15.00	100.00

# **5.2.18 SLNA Profile**

SLNA User can update their profile detail using this form.

SLNA Profile	
Particulars	Information
SLNA Name	Watershed Department Karnataka
Office Address	
Office Telephone Number	
Alternate Telephone Number	
Fax Number	
Official Email ID	
Alternate Email ID	
Contact Officer Name	
Contact Officer Designation	
Contact Officer Mobile Number	
	Update

Under Pradhan Mantri Krishi Sinchayee Yojana (WDC-PMKSY)

Department of Land Resources (DoLR)

Ministry of Rural Development, Govt. of India

# 5.2.19 Define Block / Villages



#### ❖ Add new Block

- 1. Select Define Block
- 2. Select District
- 3. Click on 'ADD'
- 4. Fill information in all Mandatory (Compulsory) Fields in the Popup window
- 5. Click on 'Save'

# Edit/Update already saved Block

- 1. Select Define Block
- 2. Select District
- 3. Select Record
- 4. Click on 'Edit' button to open the record for Editing.
- 5. Make changes
- 6. Click on 'Update' button to save changes

#### Delete already saved Block

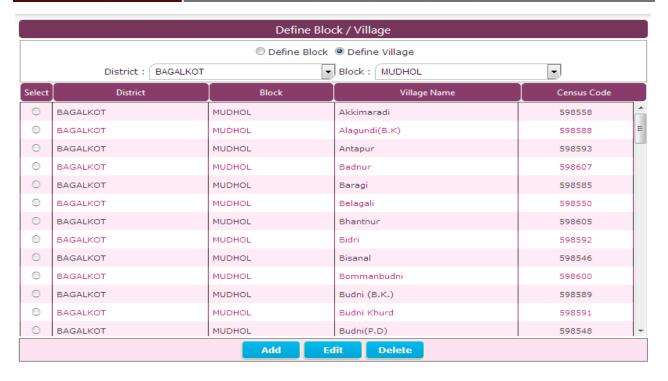
- 1. Select Define Block
- 2. Select District
- 3. Select Record
- 4. Click on 'Delete' button
- 5. Click on "Yes" to confirm your action

# Watershed Detail Project Report Preparation Application for WDC-PMKSY

Under Pradhan Mantri Krishi Sinchayee Yojana (WDC-PMKSY)

Department of Land Resources (DoLR)

Ministry of Rural Development, Govt. of India



### \* Add new Villages

- 1. Select Define Villages
- 2. Select District & Block
- 3. Click on 'ADD'
- 4. Fill information in all Mandatory (Compulsory) Fields in the Popup window
- 5. Click on 'Save'

#### Edit/Update already saved Villages

- 1. Select Define Villages
- 2. Select District & Block
- 3. Select Record
- 4. Click on 'Edit' button to open the record for Editing.
- 5. Make changes
- 6. Click on 'Update' button to save changes

### Delete already saved Villages

- 1. Select Define Villages
- 2. Select District & Block
- 3. Select Record
- 4. Click on 'Delete' button
- 5. Click on "Yes" to confirm your action

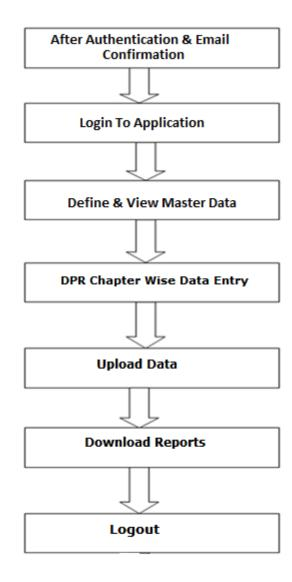
Under Pradhan Mantri Krishi Sinchayee Yojana (WDC-PMKSY)

Department of Land Resources (DoLR)

Ministry of Rural Development, Govt. of India

# 6. How to Use Application at PIA Level

# 6.1 Data Flow Diagram at PIA level



#### Watershed Detail Project Report Preparation Application for WDC-PMKSY

Under Pradhan Mantri Krishi Sinchayee Yojana (WDC-PMKSY)

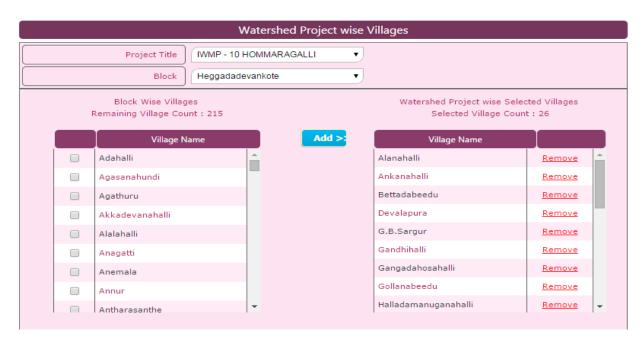
Department of Land Resources (DoLR)

Ministry of Rural Development, Govt. of India

#### 6.2. Master Data at PIA Level

- 1. Define Watershed Project wise Villages
- 2. View Project Wise Micro-Watershed Code
- 3. Define Village Wise Micro-Watershed Code
- 4. Define Season Wise Crops
- 5. View Soil and Moisture Conservation Activities
- 6. View Water Harvesting Activities
- 7. View Vegetative cover Activities
- 8. Define Livelihood Activities
- 9. Define Micro-Enterprises and Production System Activities
- 10. View Training Providing Institutes
- 11. Define Name of Training Programs
- 12. View Component wise Phasing of IWMP Funds
- 13. View Activity wise Unit Cost Norm
- 14. View Training Program wise Unit Cost Norms
- 15. Define Village

# 6.2.1. Define Watershed Project wise Villages



Here PIA has to enter the project wise villages present in the selected project.

- Add new Watershed Project wise Villages
- 1. Select Project Title
- Select Block
- 3. Select village from list Block wise villages
- 4. Click on 'ADD>>'

#### Watershed Detail Project Report Preparation Application for WDC-PMKSY

Under Pradhan Mantri Krishi Sinchayee Yojana (WDC-PMKSY)

Department of Land Resources (DoLR)

Ministry of Rural Development, Govt. of India

- Delete already saved Watershed Project wise Villages
- 1. Select Project Title
- 2. Select Block
- 3. Select Village from list Block wise villages
- 4. Click on Remove

#### **6.2.2 View Project Wise Micro-Watershed Code**

Note: - PIA User Only View this Form and Cannot Add, Update/Edit or Delete Data from this form



#### 6.2.3 Define Village Wise Micro-Watershed Code



PIA has to link village wise micro watershed codes present in the selected project.

#### Watershed Detail Project Report Preparation Application for WDC-PMKSY

Under Pradhan Mantri Krishi Sinchayee Yojana (WDC-PMKSY)

Department of Land Resources (DoLR)

Ministry of Rural Development, Govt. of India

#### Add new Village wise Micro-Watershed Code

- 1. Select Project title
- 2. Select Village
- 3. Select Micro-watershed from list Project wise Micro-Watershed code
- 4. Click on 'ADD>>'
- Delete already saved Village wise Micro-Watershed Code
- 1. Select Project title
- 2. Select Village
- Select Micro-watershed from list Project wise Micro-Watershed code
- 4. Click on 'Remove'

### 6.2.4 Define Season Wise Crops



PIA can also enter the season wise crops present in the selected watershed project, if SLNA has entered the season wise same crops, please don't enter again same crops.

#### Add new Season wise Crop

- 1. Click on 'ADD'
- 2. Fill information in all Mandatory (Compulsory) Fields on the form
- 3. Click on 'Save'

#### Edit/Update already saved Season wise Crop

- 1. Select Crop Name
- 2. Click on 'Edit' button to open the record for Editing.
- 3. Make changes
- 4. Click on 'Update' button to save changes

# Watershed Detail Project Report Preparation Application for WDC-PMKSY

Under Pradhan Mantri Krishi Sinchayee Yojana (WDC-PMKSY)
Department of Land Resources (DoLR)
Ministry of Rural Development, Govt. of India

# Delete already saved Season wise Crop

- 1. Select Crop Name
- 2. Click on 'Delete' button
- 3. Click on 'Yes' to confirm your action

#### 6.2.5 View Soil and Moisture Conservation Activities

Note: - PIA User Only View this Form and Cannot Add, Update/Edit or Delete Data from this form

View Soil and Moist	ure Conservation Activ	ities
Activity Name	Activity Unit	Work Code 💡
Nala Revetment-STONE	М	KR_SMC_037
Pipe Weir(Stone Weir)	Nos.	KR_SMC_030
Rubble Check	М	KR_SMC_035
Sand Filled Cement Bag Checks-Model-1	М	KR_SMC_032
Shrub Check	М	KR_SMC_013
Sod Strip	М	KR_SMC_011
Sodded Earthen Check	М	KR_SMC_012
Trench Cum Bund	RMT	KR_SMC_002
Trenching	CuM	KR_SMC_033
Vegitative Flumes	Nos.	KR_SMC_014
Waste Weir-COF	Nos.	KR_SMC_023
Water Ways	М	KR_SMC_010
Zingg Terracing	На	KR_SMC_003

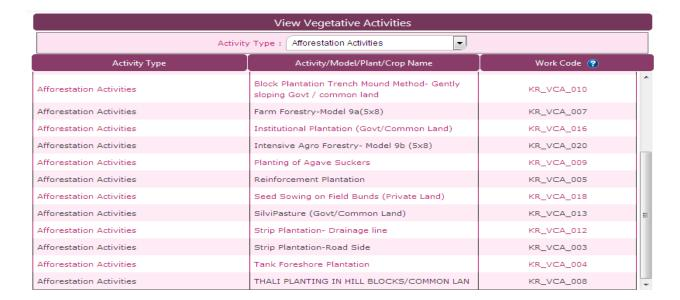
#### **6.2.6 View Water Harvesting Activities**

Note: - PIA User Only View this Form and Cannot Add, Update/Edit or Delete Data from this form

View Water Harvesting Activities								
Activity Name	Activity Unit	Run off Stored Per Unit	Work Code 💡					
Loose Rock Ravine Reclamation	Nos.	0.000	KR_WHA_016	<u> </u>				
Loose Rock Ravine Reclamation Structure-LRRS/RFD	Nos.	0.000	KR_WHA_017					
Mini Percolation Tank	Nos.	1.250	KR_WHA_006					
Nala Bund	Nos.	4.500	KR_WHA_008					
Percolation Tank	Nos.	0.000	KR_WHA_018					
Recharge Pit-Sand Filter	Nos.	0.000	KR_WHA_013					
Recharge Pit-Stone Revitment	Nos.	0.000	KR_WHA_014					
Recharge Through Failed Open Well	Nos.	0.000	KR_WHA_010					
Seepage Pond - Lateritic Soils of Hilly,zone	Nos.	0.000	KR_WHA_009	Ε				
Shallow Well with RCC rings	Nos.	0.000	KR_WHA_011					
Shallow-Seepage Wells in Hilly Zone	Nos.	0.000	KR_WHA_012					
Sunken Pond	Nos.	0.560	KR_WHA_002					
Vented Dam(VD)-RCC	Nos.	0.000	KR_WHA_019	+				

#### **6.2.7 View Vegetative cover Activities**

Note: - PIA User Only View this Form and Cannot Add, Update/Edit or Delete Data from this form



#### 6.2.8 Define Livelihood Activities



#### Add new Livelihood Activities

- 1. Click on 'ADD'
- 2. Fill information in all Mandatory (Compulsory) Fields on the form
- 3. Click on 'Save'

#### Edit/Update already saved Livelihood Activities

- 1. Select Training Program Name
- 2. Click on 'Edit' button to open the record for Editing.
- 3. Make changes
- 4. Click on 'Update' button to save changes

#### Delete already saved Livelihood Activities

- 1. Select Training Program Name
- 2. Click on 'Delete' button
- 3. Click on 'Yes' to confirm your action

Under Pradhan Mantri Krishi Sinchayee Yojana (WDC-PMKSY)

Department of Land Resources (DoLR)

Ministry of Rural Development, Govt. of India

### **6.2.9 Define Micro-Enterprises and Production System Activities**

	Micro-Enterprises and Production	System A	ctivities	
Select	Activity Name	Activity Unit	Work Code	•
0	Agriculture Systems-Different Cropping System	На	KR_MEP_002	
0	agriculturel systems -different cropping system	Ha	KR_MEP_025	=
0	agriculturel systems-different croping system	На	KR_MEP_024	
0	agriculturel systems-different cropping system	Ha	KR_MEP_026	
0	Backyard Poultry	Nos.	KR_MEP_001	
0	Forestry System-Intensive Agro-Forestry Model	Ha	KR_MEP_004	
0	Forestry System-Raising plants of 5X8 and distribution to Beneficiaries	На	KR_MEP_005	
0	FORESTRY SYTEM	Nos.	KR_MEP_023	
0	Horticulture systems-Beekeeping (2	Ha	KR MEP 006	+
	Add Edit	Delete		

- Add new Micro-Enterprises and Production System
- 1. Click on 'ADD'
- 2. Fill information in all Mandatory (Compulsory) Fields on the form
- 3. Click on 'Save'
- Edit/Update already saved Micro-Enterprises and Production System
- 1. Select Activity Name
- 2. Click on 'Edit' button to open the record for Editing.
- 3. Make changes
- 4. Click on 'Update' button to save changes
- Delete already saved Micro-Enterprises and Production System
- 1. Select Activity Name
- 2. Click on 'Delete' button
- 3. Click on 'Yes' to confirm your action

#### **6.2.10** View Training Providing Institutes

Note: - PIA User can only View this Form and Cannot Add, Update/Edit or Delete Data from this form

Under Pradhan Mantri Krishi Sinchayee Yojana (WDC-PMKSY)

Department of Land Resources (DoLR)

Ministry of Rural Development, Govt. of India

	Vie	View Training Providing Institutes							
Type of Institute	Name of Institute	Area of Specialization							
Central Govt. Dept.	DOLR	Information Technology, Natural Resource Management	^						
Central Govt. Institutes	Fiscal policy Institute	Others, Market Linkages, Planning							
Central Govt. Institutes	NIRD and PR	Agriculture, Remote Sensing, Ground Water, Others, Agriculture Engineering, Crop Science, GIS, Market Linkages, Natural Resource Management, Planning							
State Govt. Dept.	District agriculture taining centre	Capacity Building, Agriculture, Animal Husbandry, Agriculture Engineering, Agro Climatic Condition, Climate Change, Crop Production, Crop Science, Documentation							
State Govt. Dept.	Taluka Watershed Development Office HDK	Capacity Building, Agriculture, Horticulture, Animal Husbandry, Water Resource Managment, Livelihoods, Entrepreneurship Development, Others							
State Govt. Institutes	Administrative training institute	Administration							
State Govt. Institutes	District training institute	Others, Administration							
Universities	Universities of Agricultural Sciences, krishi vignyana kendra farmer training institute	Capacity Building, Agriculture, Agriculture Engineering, Agro Climatic Condition, Climate Change, Crop Production, Crop Science, Documentation	-						

#### **6.2.11 Define Name of Training Programs**



### Add new Training Programs

- 1. Click on 'ADD'
- 2. Fill information in all Mandatory (Compulsory) Fields on the form
- 3. Click on 'Save'
- Edit/Update already saved Training Programs

### Watershed Detail Project Report Preparation Application for WDC-PMKSY

Under Pradhan Mantri Krishi Sinchayee Yojana (WDC-PMKSY)

Department of Land Resources (DoLR)

Ministry of Rural Development, Govt. of India

- 1. Select Training Program Name
- 2. Click on 'Edit' button to open the record for Editing.
- 3. Make changes
- 4. Click on 'Update' button to save changes
- Delete already saved Training Programs
- 1. Select Training Program Name
- 2. Click on 'Delete' button
- 3. Click on 'Yes' to confirm your action

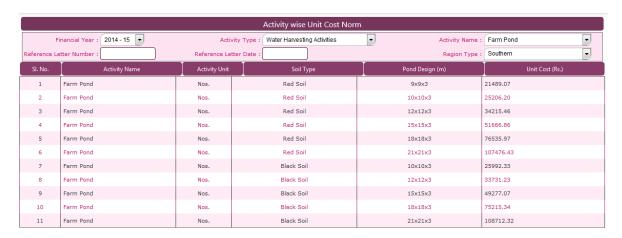
# **6.2.12** View Component wise Phasing of IWMP Funds

Note: - PIA User Only View this Form and Cannot Add, Update/Edit or Delete Data from this form

Componentwise Phasing of IWMP Funds									
Name of Component	First Year	Second Year	Third Year	Fourth Year	Fifth Year	Total Percentage			
Administrative Cost	2.00	2.00	2.00	2.00	2.00	10.00			
Monitoring		0.25	0.25	0.25	0.25	1.00			
Evaluation		0.30		0.30	0.40	1.00			
E.P.A.	4.00					4.00			
Capacity Building	3.00	1.00	1.00			5.00			
D.P.R. Preparation	1.00					1.00			
Livelihood Activities			4.50	4.50		9.00			
Microenterprises & Production System			5.00	5.00		10.00			
Consolidation Phase				1.00	2.00	3.00			
Watershed Development Work		6.45	19.60	19.60	10.35	56.00			
Total:	10.00	10.00	32.35	32.65	15.00	100.00			

#### 6.2.13 View Activity wise Unit Cost Norms

Note: - PIA User Only View this Form and Cannot Add, Update/Edit or Delete Data from this form



#### 6.2.14 View Training Program wise Unit Cost Norms

Note: - PIA User Only View this Form and Cannot Add, Update/Edit or Delete Data from this form



#### 6.2.15 Define Village



#### Add new Villages

- 6. Select District & Block
- 7. Click on 'ADD'
- 8. Fill information in all Mandatory (Compulsory) Fields in the Popup window
- 9. Click on 'Save'
- Edit/Update already saved Villages
- 7. Select District & Block
- 8. Select Record
- 9. Click on 'Edit' button to open the record for Editing.

# Watershed Detail Project Report Preparation Application for WDC-PMKSY

Under Pradhan Mantri Krishi Sinchayee Yojana (WDC-PMKSY)
Department of Land Resources (DoLR)
Ministry of Rural Development, Govt. of India

- 10. Make changes
- 11. Click on 'Update' button to save changes
- ❖ Delete already saved Villages
- 6. Select District & Block
- 7. Select Record
- 8. Click on 'Delete' button
- 9. Click on "Yes" to confirm your action

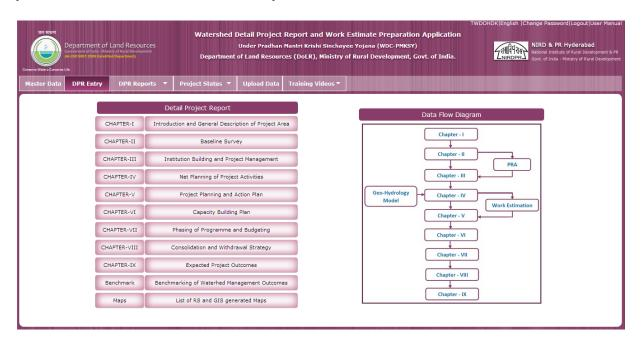
Under Pradhan Mantri Krishi Sinchayee Yojana (WDC-PMKSY)

Department of Land Resources (DoLR)

Ministry of Rural Development, Govt. of India

#### 6.4 DPR Chapter wise Data Entry

### Chapter 1. Introduction and General Description



To do the data entry PIA need to click on the Chapter 1 chapter Introduction and General Description of Project Area



After click on the Chapter 1 chapter Introduction and General Description of Project Area,

PIA needs to select the Project Title & Village Name & click on OK.

Under Pradhan Mantri Krishi Sinchayee Yojana (WDC-PMKSY)

Department of Land Resources (DoLR)

Ministry of Rural Development, Govt. of India

#### **Chapter 1.1 Ongoing Development Programmes in the Project Area**

	Details of Ongoing Development Programmes in the Project Area								
Select	Select Name of Program Implementing Agency Objective of Program			Commencement Year	Villages Covered	Project Cost (in Lacs)			
0	Nil	Nil	Nil	-	Nil	A			
	Add Edit Delete								

#### Add new Data

- 1. Click on 'ADD'
- 2. Fill information in all Mandatory (Compulsory) Fields on the form
- 3. Click on 'Save'


### Edit/Update already saved data

- 1. Select data
- 2. Click on 'Edit' button to open the record for Editing.
- 3. Make changes
- 4. Click on 'Update' button to save changes

### Delete already saved data

- 1. Select entered data
- 2. Click on 'Delete' button
- 3. Click on 'Yes' to confirm your action

#### Chapter 1.2 Previous Watershed Programmes Implemented in the Project Area



#### ❖ Add new Data

- 1. Click on 'ADD'
- 2. Fill information in all Mandatory (Compulsory) Fields on the form
- 3. Click on 'Save'

### Edit/Update already saved data

- 1. Select data
- 2. Click on 'Edit' button to open the record for Editing.
- 3. Make changes
- 4. Click on 'Update' button to save changes

Under Pradhan Mantri Krishi Sinchayee Yojana (WDC-PMKSY)

Department of Land Resources (DoLR)

Ministry of Rural Development, Govt. of India

### Delete already saved data

- 1. Select entered data
- 2. Click on 'Delete' button
- 3. Click on 'Yes' to confirm your action

#### **Chapter 1.3 Climatic Conditions of Last Ten Years**

		Climatic	Condition of Last Te	n Years				
Select	Year	A Dainfall ()	Highest Rainfall	Temper	Temperature (°C)		Relative Humidity (%)	
Select	Year	Average Rainfall (mm)	Intensity in a Day (mm)	Max.	Min.	Max.	Min.	
0	2013 - 14	388.90	0.00				_	
0	2012 - 13	432.30	0.00					
0	2011 - 12	989.20	0.00					
0	2010 - 11	834.60	0.00					
0	2009 - 10	822.40	0.00					
0	2008 - 09	903.80	0.00					
0	2007 - 08	875.60	0.00					
0	2006 - 07	1039.30	0.00					
0	2005 - 06	785.30	0.00					
0	2004 - 05	885.00	0.00				-	
		Add	Edit D	elete				
mm :	Mili Meter °C	: Degree Centigrade	%: Percentage					

#### Add new Data

- 1. Click on 'ADD'
- 2. Fill information in all Mandatory (Compulsory) Fields on the form
- 3. Click on 'Save'

# Edit/Update already saved data

- 1. Select data
- 2. Click on 'Edit' button to open the record for Editing.
- 3. Make changes
- 4. Click on 'Update' button to save changes

#### Delete already saved data

- 1. Select entered data
- 2. Click on 'Delete' button
- 3. Click on 'Yes' to confirm your action

### **Chapter 1.4 Natural Calamities in the Project Area**

	Details of Natural Calamities in the Project Area								
Select Name of Calamity	Name of Calamity	Number of Villages		Periodicity	Name of Affected Villages				
Select	Name of Calamity	Affected	Not Affected	Periodicity	Name of Affected Villages				
Θ	Drought	24	2	Once in 5-6 years	Alanahalli, Ankanahalli, Devalapura, Gandhihalli, Halladamanuganahalli, Kottegala, Masanakuppe, Pura				
	Add Edit Delete								

#### Add new Data

- 1. Click on 'ADD'
- 2. Fill information in all Mandatory (Compulsory) Fields on the form
- 3. Click on 'Save'

#### Edit/Update already saved data

- 1. Select data
- 2. Click on 'Edit' button to open the record for Editing.
- 3. Make changes
- 4. Click on 'Update' button to save changes

#### Delete already saved data

- 1. Select entered data
- 2. Click on 'Delete' button
- 3. Click on 'Yes' to confirm your action

### Chapter 1.5 Details of Soil Erosion in the Project Area



#### Add new Data

- 1. Click on 'ADD'
- 2. Fill information in all Mandatory (Compulsory) Fields on the form
- 3. Click on 'Save'

### Edit/Update already saved data

1. Select data

# Watershed Detail Project Report Preparation Application for WDC-PMKSY

Under Pradhan Mantri Krishi Sinchayee Yojana (WDC-PMKSY)
Department of Land Resources (DoLR)
Ministry of Rural Development, Govt. of India

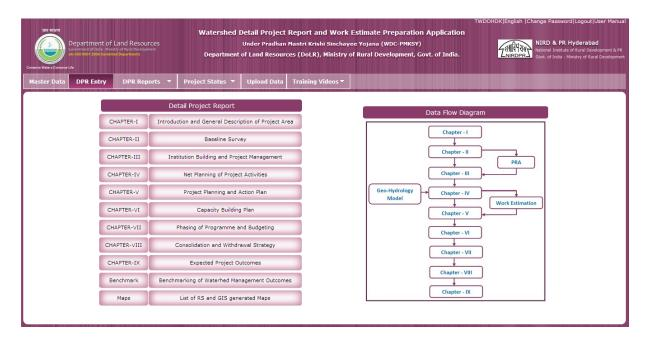
- 2. Click on 'Edit' button to open the record for Editing.
- 3. Make changes
- 4. Click on 'Update' button to save changes
- Delete already saved data
  - 1. Select entered data
  - 2. Click on 'Delete' button
  - 3 Click on 'Yes' to confirm your action

Under Pradhan Mantri Krishi Sinchayee Yojana (WDC-PMKSY)

Department of Land Resources (DoLR)

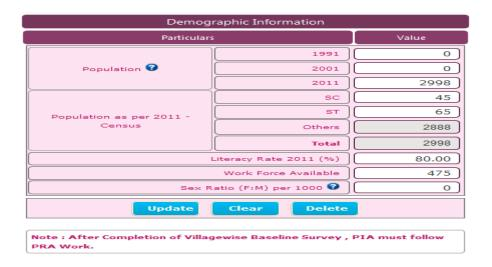
Ministry of Rural Development, Govt. of India

#### **Chapter 2 . Baseline Survey**



To do the data entry PIA need to click on the Chapter 2 Baseline Survey

### **Chapter 2.1 Demographic Information**



#### Add new Data

- 1. Fill information in all Mandatory (Compulsory) Fields on the form
- 2. Click on 'Save'

#### Edit/Update already saved data

- 1 Make changes on the formal
- 2. Click on 'Update' to save changes

Under Pradhan Mantri Krishi Sinchayee Yojana (WDC-PMKSY)

Department of Land Resources (DoLR)

Ministry of Rural Development, Govt. of India

# ❖ Delete already saved data

- 1. Click on 'Delete' button.
- 2. Click on 'Yes' to confirm your action

#### Clear already saved data

1. Click on 'Clear'

## **Chapter 2.2 Household Information**

Household Information						
Particulars	Value					
Total Household in Village	689					
BPL Households	677					
Landless Household Present in Village	120					
Percent of BPL Household	98.26					
Percent of Landless Household	17.42					
Update Clear D	elete					

#### Add new Data

- 1. Fill information in all Mandatory (Compulsory) Fields on the form
- 2. Click on 'Save'

#### Edit/Update already saved data

- 1 Make changes on the form
- 2. Click on 'Update' to save changes

### Delete already saved data

- 1. Click on 'Delete' button.
- 2. Click on 'Yes' to confirm your action

### Clear already saved data

1. Click on 'Clear'

Under Pradhan Mantri Krishi Sinchayee Yojana (WDC-PMKSY)

Department of Land Resources (DoLR)

Ministry of Rural Development, Govt. of India

#### **Chapter 2.3 Migration Status**



#### Add new Data

- 1. Fill information in all Mandatory (Compulsory) Fields on the form
- 2. Click on 'Save'

#### Edit/Update already saved data

- 1 Make changes on the form
- 2. Click on 'Update' button to save changes

# Delete already saved data

- 1. Click on 'Delete' button
- 2. Click on 'Yes' to confirm your action

### Clear already saved data

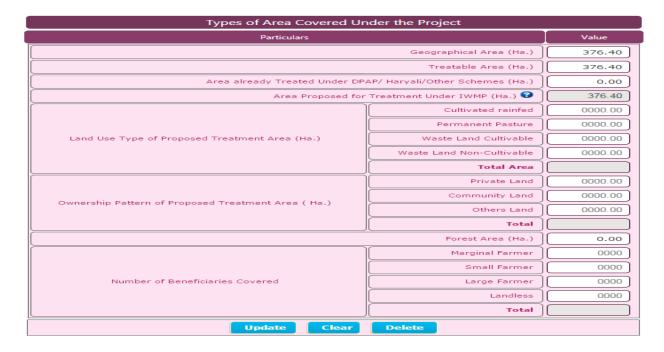
1. Click on 'Clear'

Under Pradhan Mantri Krishi Sinchayee Yojana (WDC-PMKSY)

Department of Land Resources (DoLR)

Ministry of Rural Development, Govt. of India

# **Chapter 2.4 Types of Area Covered Under the Project**



#### Add new Data

- 1. Fill information in all Mandatory (Compulsory) Fields on the form
- 2. Click on 'Save'

### Edit/Update already saved data

- 1 Make changes on the form
- 2. Click on 'Update' button to save changes

#### Delete already saved data

- 1. Click on 'Delete'
- 2. Click on 'Yes' to confirm your action

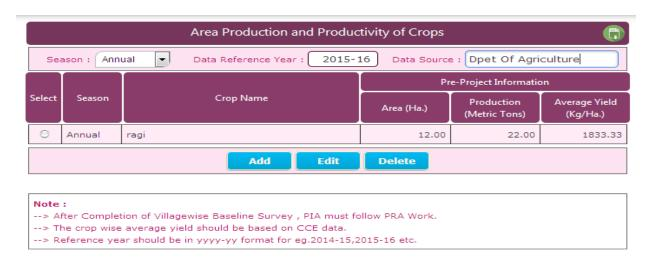
### Clear already saved data

Under Pradhan Mantri Krishi Sinchayee Yojana (WDC-PMKSY)

Department of Land Resources (DoLR)

Ministry of Rural Development, Govt. of India

#### **Chapter 2.5 Area Production and Productivity of Crops**



#### Add new Data

- 1. Select Season
- 2. Click on 'ADD' button
- 2. ADD window open
- 2. Fill information in all Mandatory (Compulsory) Fields on ADD window
- 3. Click on 'Save' button

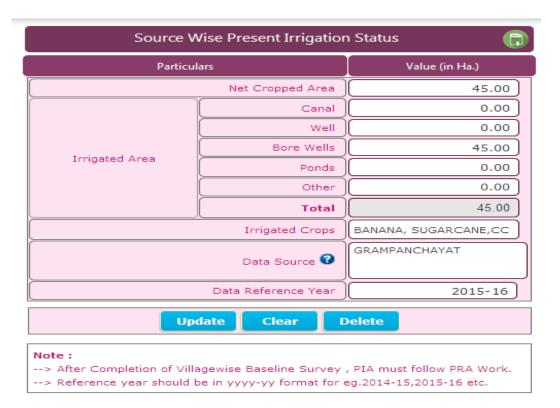
#### Edit/Update already saved data

- 1. Select data
- 2. Click on 'Edit' button to open the record for Editing.
- 3. Make changes
- 4. Click on 'Update' button to save changes

#### Delete already saved data

- 1. Select entered Record
- 2. Click on 'Delete' button
- 3. Click on 'Yes' to confirm your action

#### **Chapter 2.6 Source Wise Present Irrigation Status**



#### Add new Data

- 1. Fill information in all Mandatory (Compulsory) Fields on the form
- 2. Click on 'Save' button

# Edit/Update already saved data

- 1 Make changes on the form
- 2. Click on 'Update' button to save changes

#### Delete already saved data

- 1. Click on 'Delete' button
- 2. Click on 'Yes' to confirm your action

# Clear already saved data

### **Chapter 2.7 Land Holding Pattern in the Project Area**



Add new Data

- 1. Fill information in all Mandatory (Compulsory) Fields on the form
- 2. Click on 'Save' button

#### Edit/Update already saved data

- 1 Make changes on the form
- 2. Click on 'Update' button to save changes

### Delete already saved data

- 1. Click on 'Delete' button
- 2. Click on 'Yes' to confirm your action

#### Clear already saved data

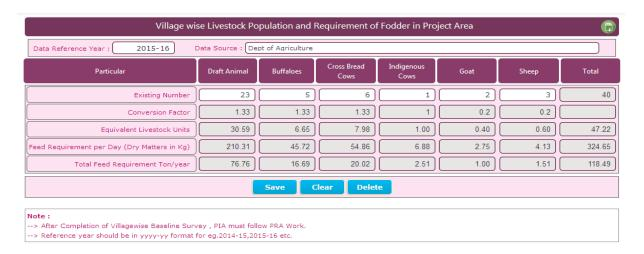
- 1. Click on 'Clear' button
- 3. Click on 'Yes' to confirm your action

Under Pradhan Mantri Krishi Sinchayee Yojana (WDC-PMKSY)

Department of Land Resources (DoLR)

Ministry of Rural Development, Govt. of India

### Chapter 2.8 Village wise Livestock Population and Requirement of Fodder in Project Area



#### Add new Data

- 1. Fill information in all Mandatory (Compulsory) Fields on the form
- 2. Click on 'Save' button

#### Edit/Update already saved data

- 1 Make changes on the form
- 2. Click on 'Update' button to save changes

#### Delete already saved data

- 1. Click on 'Delete' button
- 2. Click on 'Yes' to confirm your action

## Clear already saved data

Under Pradhan Mantri Krishi Sinchayee Yojana (WDC-PMKSY)

Department of Land Resources (DoLR)

Ministry of Rural Development, Govt. of India

#### **Chapter 2.9 Village wise Fodder Requirement and Availability**



#### Add new Data

- 1. Fill information in all Mandatory (Compulsory) Fields on the form
- 2. Click on 'Save' button

#### Edit/Update already saved data

- 1 Make changes on the form
- 2. Click on 'Update' button to save changes

#### Delete already saved data

- 1. Click on 'Delete' button
- 2. Click on 'Yes' to confirm your action

### Clear already saved data

Under Pradhan Mantri Krishi Sinchayee Yojana (WDC-PMKSY)

Department of Land Resources (DoLR)

Ministry of Rural Development, Govt. of India

## **Chapter 2.10 Livelihood Pattern**



#### Add new Data

- 1. Fill information in all Mandatory (Compulsory) Fields on the form
- 2. Click on 'Save' button

#### Edit/Update already saved data

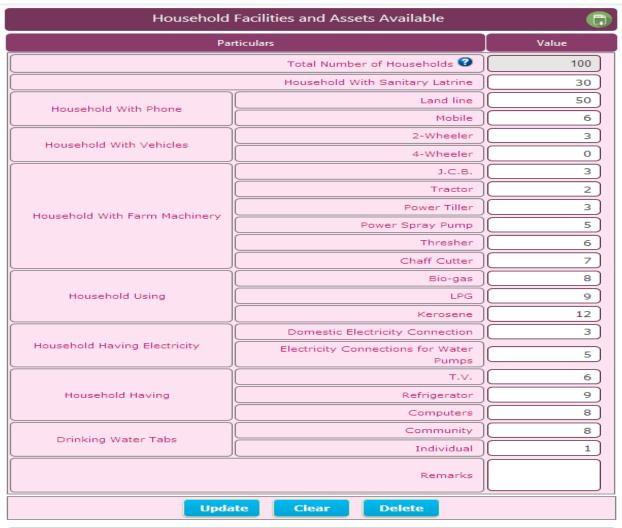
- 1 Make changes on the form
- 2. Click on 'Update' button to save changes

### Delete already saved data

- 1. Click on 'Delete' button
- 2. Click on 'Yes' to confirm your action

#### Clear already saved data

#### **Chapter 2.11 House Hold Facilities and Assets Available**



Note: After Completion of Villagewise Baseline Survey, PIA must follow PRA Work.

#### Add new Data

- 1. Fill information in all Mandatory (Compulsory) Fields on the form
- 2. Click on 'Save' button

### Edit/Update already saved data

- 1 Make changes on the form
- 2. Click on 'Update' button to save changes

#### Delete already saved data

- 1. Click on 'Delete' button
- 2. Click on 'Yes' to confirm your action

#### Clear already saved data

Under Pradhan Mantri Krishi Sinchayee Yojana (WDC-PMKSY)

Department of Land Resources (DoLR)

Ministry of Rural Development, Govt. of India

### **Chapter 2.12 Details of Infrastructure in the Project Area**



#### Add new Data

- 1. Fill information in all Mandatory (Compulsory) Fields on the form
- 2. Click on 'Save' button

#### Edit/Update already saved data

- 1 Make changes on the form
- 2. Click on 'Update' button to save changes

# Delete already saved data

- 1. Click on 'Delete' button
- 2. Click on 'Yes' to confirm your action

#### Clear already saved data

1. Click on 'Clear' button

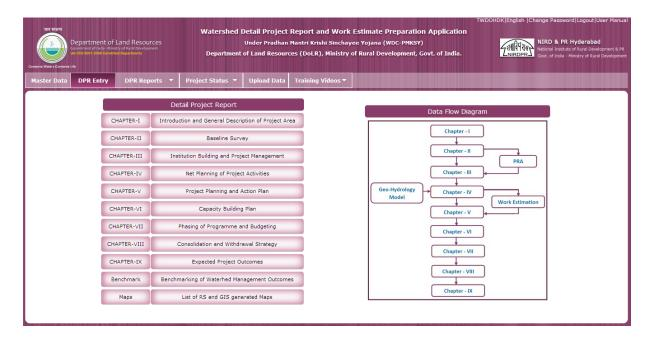
Note: After Completion of Village wise Baseline Survey, PIA must follow PRA Work.

Under Pradhan Mantri Krishi Sinchayee Yojana (WDC-PMKSY)

Department of Land Resources (DoLR)

Ministry of Rural Development, Govt. of India

### **Chapter 3. Institution Building and Project Management**



PIA need to click on the Chapter 3 Institution Building and Project Management

Chapter 3.1 Details of Project Implementing Agency



#### Watershed Detail Project Report Preparation Application for WDC-PMKSY

Under Pradhan Mantri Krishi Sinchayee Yojana (WDC-PMKSY)

Department of Land Resources (DoLR)

Ministry of Rural Development, Govt. of India

#### Add new Data

- 1. Fill information in all Mandatory (Compulsory) Fields on the form
- 2. Click on 'Save' button

#### Edit/Update already saved data

- 1 Make changes on the form
- 2. Click on 'Update' button to save changes

#### Delete already saved data

- 1. Click on 'Delete' button
- 2. Click on 'Yes' to confirm your action

### Clear already saved data

1. Click on 'Clear' button

### **Chapter 3.2 Details of Staff at Project Implementing Agency**



#### Add new Data

- 1. Click on 'ADD' button
- 2. ADD window open
- 2. Fill information in all Mandatory (Compulsory) Fields on popup window
- 3. Click on 'Save' button

#### Edit/Update already saved data

- 1. Select Record
- 2. Click on 'Edit' button to open the record for Editing.
- 3. Make changes in Edit window
- 4. Click on 'Update' button to save changes

#### Delete already saved data

- 1. Select entered Record
- 2. Click on 'Delete' button
- 3. Click on 'Yes' to confirm your action

### Chapter 3.3 Details of Watershed Development Team (WDT) in the Project Area



### Add new Data

- 1. Click on 'ADD' button
- 2. ADD window open
- 2. Fill information in all Mandatory (Compulsory) Fields on popup window
- 3. Click on 'Save' button

### Edit/Update already saved data

- 1. Select Record
- 2. Click on 'Edit' button to open the record for Editing.
- 3. Make changes in EDIT window
- 4. Click on 'Update' button to save changes

#### Delete already saved data

- 1. Select entered Record
- 2. Click on 'Delete' button
- 3. Click on 'Yes' to confirm your action

### **Chapter 3.4 Watershed Committee Detail**



### Watershed Detail Project Report Preparation Application for WDC-PMKSY

Under Pradhan Mantri Krishi Sinchayee Yojana (WDC-PMKSY)

Department of Land Resources (DoLR)

Ministry of Rural Development, Govt. of India

#### Add new Data

- 1. Fill information in all Mandatory (Compulsory) Fields on the form
- 2. Click on 'Save' button

#### Edit/Update already saved data

- 1 Make changes on the form
- 2. Click on 'Update' button to save changes

#### Clear already saved data

1. Click on 'Clear' button

#### **Chapter 3.4A. Watershed Committee Member Detail**



#### Add new Data

- 1. Click on 'ADD' button
- 2. ADD window open
- 2. Fill information in all Mandatory (Compulsory) Fields on popup window
- 3. Click on 'Save' button

# Edit/Update already saved data

- 1. Select Record
- 2. Click on 'Edit' button to open the record for Editing.
- 3. Make changes in EDIT window
- 4. Click on 'Update' button to save changes

# Delete already saved data

- 1. Select entered Record
- 2. Click on 'Delete' button
- 3. Click on 'Yes' to confirm your action

Under Pradhan Mantri Krishi Sinchayee Yojana (WDC-PMKSY)

Department of Land Resources (DoLR)

Ministry of Rural Development, Govt. of India

#### **Chapter 3.5 Details of Project Fund Accounts of Watershed Committee**



#### Add new Data

- 1. Select the Watershed Committee
- 2. Select Account Name
- 3. Click on 'ADD' button
- 4. ADD window open
- 5. Fill information in all Mandatory (Compulsory) Fields on ADD window
- 6. Click on 'Save' button

#### Edit/Update already saved data

- 1. Select Record
- 2. Click on 'Edit' button record open in popup window
- 3. Make changes in EDIT window
- 4. Click on 'Update' button to save changes

#### Delete already saved data

- 1. Select entered Record
- 2. Click on 'Delete' button
- 3. Click on 'Yes' to confirm your action

#### Chapter 3.6 Self Help Groups (SHGs) Details



#### Add new Data

- 1. Click on 'ADD' button
- 2. ADD window open
- 2. Fill information in all Mandatory (Compulsory) Fields on ADD window
- 3. Click on 'Save' button

#### Watershed Detail Project Report Preparation Application for WDC-PMKSY

Under Pradhan Mantri Krishi Sinchayee Yojana (WDC-PMKSY)

Department of Land Resources (DoLR)

Ministry of Rural Development, Govt. of India

#### Edit/Update already saved data

- 1. Select Record
- 2. Click on 'Edit' button to open the record for Editing.
- 3. Make changes in EDIT window
- 4. Click on 'Update' button to save changes

### Delete already saved data

- 1. Select entered Record
- 2. Click on 'Delete' button
- 3. Click on 'Yes' to confirm your action

Note: - System is having facility to upload the data in excel format. If the PIA want to enter more quantity of the SHG details PIA can upload it. Please refer the Upload data 6.7.1 Self Help Groups (SHGs) Details in the same manual

#### Chapter 3.6A. Self Help Group Member (SHGs) Details



#### Add new Data

- 1. Click on 'ADD' button
- 2. ADD window open
- 2. Fill information in all Mandatory (Compulsory) Fields on popup window
- 3. Click on 'Save' button

### Edit/Update already saved data

- 1. Select Record
- 2. Click on 'Edit' button to open the record for Editing.
- 3. Make changes in EDIT window
- 4. Click on 'Update' button to save changes

#### Delete already saved data

- 1. Select entered Record
- 2. Click on 'Delete' button
- 3. Click on 'Yes' to confirm your action

Under Pradhan Mantri Krishi Sinchayee Yojana (WDC-PMKSY)

Department of Land Resources (DoLR)

Ministry of Rural Development, Govt. of India

Note: - System is having facility to upload the data in excel format. If the PIA want to enter more quantity of the SHG member details PIA can upload it. Please refer the Upload data 6.7.2

Self Help Group Member (SHGs) Details in the same manual

Chapter 3.7 User Groups (UG's) Details

	User Groups (UGs) Details									
Select	Users Group Name	Users Group Code	Registration Number	Number of Male	Number of Female					
0	UG11	UG11		2	0	^				
0	UG12	UG12		0	0	-				
	Add Edit Delete									

#### Add new Data

- 1. Click on 'ADD' button
- 2. ADD window open
- 2. Fill information in all Mandatory (Compulsory) Fields on ADD window
- 3. Click on 'Save' button

#### Edit/Update already saved data

- 1. Select Record
- 2. Click on 'Edit' button record open in popup window
- 3. Make changes in EDIT window
- 4. Click on 'Update' button to save changes

#### Delete already saved data

- 1. Select entered Record
- 2. Click on 'Delete' button
- 3. Click on 'Yes' to confirm your action

Note: - System is having facility to upload the data in excel format. If the PIA wants to enter, the more quantity of the User Groups (UGs) Details PIA can upload it. Please refer the Upload data 6.7.3 User Groups (UGs) Details in the same manual.

**Chapter 3.7A User Group Member (UG) Details** 

	User Group Member (UG) Details 🖲									
Select	Users Group Name	Name of Farmer	Father/Husband Name	Farmer Code	Gender	Landholding Category	Caste Category	BPL		
0	UG11	А	F	0000001	Male	Large Farmer	Schedule Caste	Yes	^	
0	UG11	В	F	0000002	Male	Marginal Farmer	Schedule Caste	Yes	+	
	Add Edit Delete									

#### Add new Data

User Manual Version V1.0

#### Watershed Detail Project Report Preparation Application for WDC-PMKSY

Under Pradhan Mantri Krishi Sinchayee Yojana (WDC-PMKSY)

Department of Land Resources (DoLR)

Ministry of Rural Development, Govt. of India

- 1. Click on 'ADD' button
- 2. ADD window open
- 3. Fill information in all Mandatory (Compulsory) Fields on ADD window
- 4. Click on 'Save' button

### Edit/Update already saved data

- 1. Select Record
- 2. Click on 'Edit' button record open in popup window
- 3. Make changes in EDIT window
- 4. Click on 'Update' button to save changes

#### Delete already saved data

- 1. Select entered Record
- 2. Click on 'Delete' button
- 3. Click on 'Yes' to confirm your action

Note: - System is having facility to upload the data in excel format. If the PIA wants to enter, the more quantity of the User Group Member (UG) Details PIA can upload it. Please refer the Upload data 6.7.4 User Group Member (UG) Details

**Chapter 3.8 Farmers Group (FG) Details** 



#### Add new Data

- 1. Click on 'ADD' button
- 2. ADD window open
- 3. Fill information in all Mandatory (Compulsory) Fields on ADD window
- 4. Click on 'Save' button

#### Edit/Update already saved data

- 1. Select Record
- 2. Click on 'Edit' button to open the record for Editing.

#### Watershed Detail Project Report Preparation Application for WDC-PMKSY

Under Pradhan Mantri Krishi Sinchayee Yojana (WDC-PMKSY)

Department of Land Resources (DoLR)

Ministry of Rural Development, Govt. of India

- 3. Make changes in EDIT window
- 4. Click on 'Update' button to save changes

#### Delete already saved data

- 1. Select entered Record
- 2. Click on 'Delete' button
- 3. Click on 'Yes' to confirm your action

Note: - System is having facility to upload the data in excel format. If the PIA wants to enter more quantity of Farmers Group (FG) Details PIA can upload it. Please refer the Upload data 6.7.5 Farmers Group (FG) Details in the same manual.

#### **Chapter 3.8A Farmers Group Member (FG) Details**



#### Add new Data

- 1. Click on 'ADD' button
- 2. ADD window open
- 2. Fill information in all Mandatory (Compulsory) Fields on ADD window
- 3. Click on 'Save' button

#### Edit/Update already saved data

- 1. Select Record
- 2. Click on 'Edit' button to open the record for Editing.
- 3. Make changes in EDIT window
- 4. Click on 'Update' button to save changes

## Delete already saved data

- 1. Select entered Record
- 2. Click on 'Delete' button
- 3. Click on 'Yes' to confirm your action

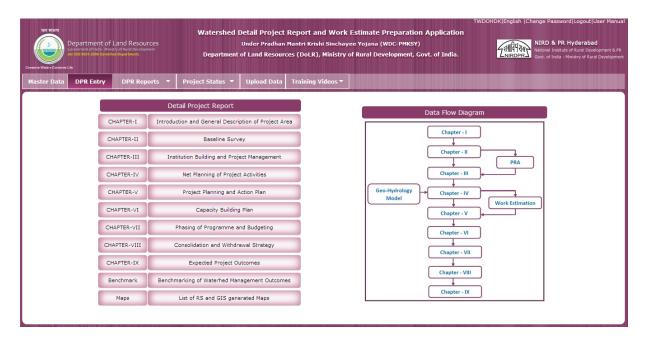
Note: - System is having facility to upload the data in excel format. If the PIA wants to enter more quantity of Farmers Group Member (FG) Details PIA can upload it. Please refer the Upload data 6.7.6 Farmer Group (FG) Member Details in the same manual.

Under Pradhan Mantri Krishi Sinchayee Yojana (WDC-PMKSY)

Department of Land Resources (DoLR)

Ministry of Rural Development, Govt. of India

### **Chapter 4. Net Planning of Project Activities**



PIA need to click on the Chapter 4 Net for Net Planning of Project Activities

**Chapter 4.1 Baseline Data - Village wise Survey Numbers** 



#### Add new Data

- 1. Click on 'ADD' button
- 2. Fill information in all Mandatory (Compulsory) Fields on the form
- 3. Click on 'Save' button

#### Edit/Update already saved data

1. Select Record

#### Watershed Detail Project Report Preparation Application for WDC-PMKSY

Under Pradhan Mantri Krishi Sinchayee Yojana (WDC-PMKSY)

Department of Land Resources (DoLR)

Ministry of Rural Development, Govt. of India

- 2. Click on 'Edit' button record open in popup window
- 3. Make changes in EDIT window
- 4. Click on 'Update' button to save changes

#### Delete already saved data

- 1. Select entered Record
- 2. Click on 'Delete' button
- 3. Click on 'Yes' to confirm your action

Note: - System is having facility to upload the data in excel format. If the PIA wants to enter large quantity of Baseline Data - Village wise Survey Numbers PIA can upload it. Please refer the Upload data 6.7.7 Baseline Data - Village Farmer Survey Number wise Area in the same manual.

**Chapter 4.1A Baseline Data - Farmer wise Survey Numbers** 

Select	Name of Farmer	Farmer Code	Survey Number	Area
0	Basudev Bhuiya	1	993	1.00
$\odot$	kenu Bhuiya	100	133	0.10
0	Tullu Yadav	11	523	2.00
$\odot$	Ashok Chauha	12	547	2.00
0	Rajdev Bhuiya	13	525	1.00
$\odot$	Musafir Mistri	14	526	1.00
$\odot$	Lalan Ravidas	2	938	1.00
$\odot$	Jawahar Prasad	21	617	2.00
0	Jattu Yadav	22	303	2.00
0	Mahavir Paswan	23	507	1.00
0	Ramdyal Yadav	24	675	2.00
$\odot$	Saryu Prasad	25	589	2.00
0	Karu Bhuiya	3	937	1.00

#### Add new Data

- 1. Click on 'ADD' button
- 2. Fill information in all Mandatory (Compulsory) Fields on the form
- 3. Click on 'Save' button

## Edit/Update already saved data

- 1. Select Record
- 2. Click on 'Edit' button to open the record for Editing.
- 3. Make changes in EDIT window
- 4. Click on 'Update' button to save changes

#### Delete already saved data

1. Select entered Record

#### Watershed Detail Project Report Preparation Application for WDC-PMKSY

Under Pradhan Mantri Krishi Sinchayee Yojana (WDC-PMKSY)

Department of Land Resources (DoLR)

Ministry of Rural Development, Govt. of India

- 2. Click on 'Delete' button
- 3. Click on 'Yes' to confirm your action

Note: - System is having facility to upload the data in excel format. If the PIA wants to enter large quantity of Baseline Data - Farmer wise Survey Numbers PIA can upload it. Please refer the Upload data 6.7.7 Baseline Data - Village Farmer Survey Number wise Area in the same manual.

**Chapter 4.3 Details of Existing Soil Moisture Conservation and Water Harvesting Activities** 

	Baseline Data - Details of Existing Soil Moisture Conservation and Water Harvesting Activities										(1)
		Survey No(	s). : - Select -								
Select	Survey Nos.	Activity Type	Activity Name	Unit	Per Unit Runoff Stored (TCM)	Existing No. of structures	Latitude (Deg-Min-Sec)	Longitude (Deg-Min-Sec)	Is In Used	Program Name	Year Of Construction
											4
	Add Edit Delete										
TCM:	Thousand	Cubic Meter									

#### Add new Data

- 1. Select Survey No(s).
- 2. Click on 'ADD' button
- 3. Fill information in all Mandatory (Compulsory) Fields on the form
- 4. Click on 'Save' button

#### Edit/Update already saved data

- 1. Select Record
- 2. Click on 'Edit' button record open in popup window
- 3. Make changes in EDIT window
- 4. Click on 'Update' button to save changes

- 1. Select entered record
- 2. Click on 'Delete' button
- 3. Click on 'Ok' to confirm your action

**Chapter 4.4 Details of Proposed Soil Moisture Conservation and Water Harvesting Activities** 



# Watershed Detail Project Report Preparation Application for WDC-PMKSY

Under Pradhan Mantri Krishi Sinchayee Yojana (WDC-PMKSY)

Department of Land Resources (DoLR)

Ministry of Rural Development, Govt. of India

Details of Proposed Soil Moisture C	onservation and Water Harvesting Activities  🔀
Particulars	Value
Rate Type	Manually
Activity Type	Soil & Moisture Conservation Activities
Activity Name	Bench Terracing
Soil Type	Hard Soils/Red Lateritic Soils
Land Slope	8%
Unit Cost	63135.00
Unit	На
Latitude	26 3 2
Longitude	65 4 1
Proposed Quantity	2.00
Total Cost (In Lacs)	1.263
Sa	clear

#### Add new Data

- 1. Select the Farmer Name OR Farmer Code
- 2. Select the Survey No
- 3. Click on 'ADD' button
- 4. Fill information in all Mandatory (Compulsory) Fields in ADD window

#### Edit/Update already saved data

- 1. Select the record from the Grid
- 2. Click on 'Edit' button to open the record for Editing.
- 3. Make changes in EDIT window
- 4. Click on 'Update' button to save changes

#### Delete already saved data

- 1. Select the record from the Grid
- 2. Click on 'Delete' button
- 3. Click on 'Yes' to confirm your action

## **Chapter 4.5 Details of Vegetative Cover Activities**



#### Watershed Detail Project Report Preparation Application for WDC-PMKSY

Under Pradhan Mantri Krishi Sinchayee Yojana (WDC-PMKSY)

Department of Land Resources (DoLR)

Ministry of Rural Development, Govt. of India

#### Add new Data

- 1. Select Plantation Type
- 2. Select Activity/Model/Plant/Crop Name
- 3. Select Farmer Name OR Farmer Code
- 4. Select Survey No
- 5. Click on 'ADD' button
- 6. Fill information in all Mandatory (Compulsory) Fields on the form
- 7. Click on 'Save' button

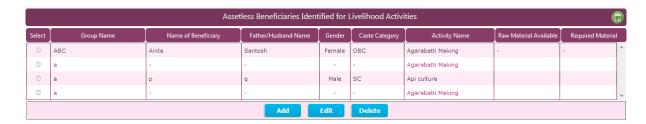
### Edit/Update already saved data

- 1. Select record
- 2. Click on 'Edit' button to open the record for Editing.
- 3. Make changes in EDIT window
- 4. Click on 'Update' button to save changes

# Delete already saved data

- 1. Select entered Record
- 2. Click on 'Delete' button
- 3. Click on 'Yes' to confirm your action

#### **Chapter 4.6 Assetless Beneficiaries Identified for Livelihood Activities**



#### Add new Data

- 1. Click on 'ADD' button
- 2. Fill information in all Mandatory (Compulsory) Fields on the form
- 3. Click on 'Save' button

Note:-1) If the benefits target is Group then there is no need to select Name of Beneficiary.

2) If the benefits target is Individual Beneficiary then needs to select Group Name and Name of Beneficiary.

## Edit/Update already saved data

- 1. Select Record
- 2. Click on 'Edit' button to open the record for Editing.

## Watershed Detail Project Report Preparation Application for WDC-PMKSY

Under Pradhan Mantri Krishi Sinchayee Yojana (WDC-PMKSY)

Department of Land Resources (DoLR)

Ministry of Rural Development, Govt. of India

- 3. Make changes in EDIT window
- 4. Click on 'Update' button to save changes

#### Delete already saved data

- 1. Select entered Record
- 2. Click on 'Delete' button
- 3. Click on 'Ok' to confirm your action

## **Chapter 4.7 Details of Micro-enterprises and Production Systems**



#### Add new Data

- 1. Click on 'ADD' button
- 2. Fill information in all Mandatory (Compulsory) Fields on the form
- 3. Click on 'Save' button

#### Edit/Update already saved data

- 1. Select data
- 2. Click on 'Edit' button to open the record for Editing.
- 3. Make changes in EDIT window
- 4. Click on 'Update' button to save changes

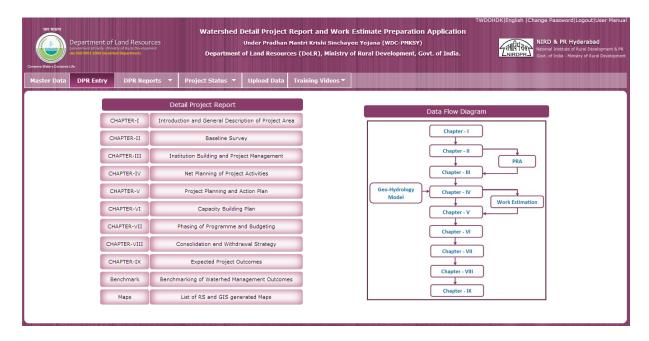
- 1. Select entered Record
- 2. Click on 'Delete' button
- 3. Click on 'Ok' to confirm your action

Under Pradhan Mantri Krishi Sinchayee Yojana (WDC-PMKSY)

Department of Land Resources (DoLR)

Ministry of Rural Development, Govt. of India

#### **Chapter 5.Project Planning and Action Plan**



PIA need to click on the Chapter 5 for Project Planning and Action Plan

#### **Chapter 5.1 Entry Point Activity**



# Add new Data

- 1. Click on 'ADD' button
- 2. Fill information in all Mandatory (Compulsory) Fields on the form
- 3. Click on 'Save' button

## Edit/Update already saved data

- 1. Select Record
- 2. Click on 'Edit' button to open the record for Editing.
- 3. Make changes in EDIT window
- 4. Click on 'Update' button to save changes

## Delete already saved data

1. Select entered Record

## Watershed Detail Project Report Preparation Application for WDC-PMKSY

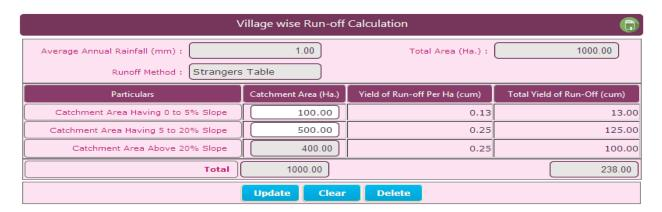
Under Pradhan Mantri Krishi Sinchayee Yojana (WDC-PMKSY)

Department of Land Resources (DoLR)

Ministry of Rural Development, Govt. of India

- 2. Click on 'Delete' button
- 3. Click on 'Yes' to confirm your action

# **Chapter 5.2 Village wise Run-off Calculation**



#### Add new Data

- 1. Fill information in all Mandatory (Compulsory) Fields on the form
- 2. Click on 'Save' button

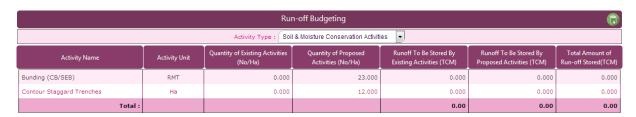
#### Edit/Update already saved data

- 1. Make changes in saved data
- 2. Click on 'Update' button to save changes

# Delete already saved data

- 1. Click on 'Delete' button
- 2. Click on 'Yes' to confirm your action

# **Chapter 5.3 Run-off Budgeting**



#### Add new Data

- 1. Select Activity Type
- 2. Record get displays as per the Activity Type

Under Pradhan Mantri Krishi Sinchayee Yojana (WDC-PMKSY)

Department of Land Resources (DoLR)

Ministry of Rural Development, Govt. of India

#### **Chapter 5.4 Soil & Moisture Conservation Activities**



#### Add new Data

- 1. Fill information in all Mandatory (Compulsory) Fields on the form
- 2. Click on 'Save' button

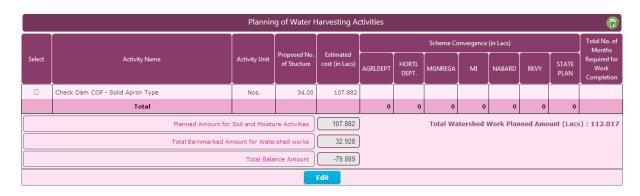
#### Edit/Update already saved data

- 1. Make changes
- 2. Click on 'Update' button to save changes

# Clear already saved data

1. Click on 'Clear' button to clear the saved data

## **Chapter 5.5 Water Harvesting Activities**



#### Add new Data

- 1. Fill information in all Mandatory (Compulsory) Fields on the form
- 2. Click on 'Save' button

#### Edit/Update already saved data

- 1. Make changes
- 2. Click on 'Update' button to save changes
- Clear already saved data

Under Pradhan Mantri Krishi Sinchayee Yojana (WDC-PMKSY)

Department of Land Resources (DoLR)

Ministry of Rural Development, Govt. of India

1. Click on 'Clear' button to clear the saved data

# **Chapter 5.6 Vegetative Cover Activities**



#### Add new Data

- 1. Select the Plantation Type
- 2. Fill information in all Mandatory (Compulsory) Fields on the form
- 3. Click on 'Save' button
- Edit/Update already saved data
  - 1. Make changes
  - 2. Click on 'Update' button to save changes
- Clear already saved data
  - 1. Click on 'Clear' button to clear the saved data

# **Chapter 5.7 Livelihood Activities**



#### Watershed Detail Project Report Preparation Application for WDC-PMKSY

Under Pradhan Mantri Krishi Sinchayee Yojana (WDC-PMKSY)

Department of Land Resources (DoLR)

Ministry of Rural Development, Govt. of India

#### Add new Data

- 1. Fill information in all Mandatory (Compulsory) Fields on the form
- 2. Click on 'Save' button


#### Edit/Update already saved data

- 1. Make changes
- 2. Click on 'Update' button to save changes

#### Clear already saved data

1. Click on 'Clear' button to clear the saved data

# **Chapter 5.8 Micro-enterprises and Production Systems for Farmers**



#### Add new Data

- 1. Fill information in all Mandatory (Compulsory) Fields on the form
- 2. Click on 'Save' button

## Edit/Update already saved data

- 1. Make changes
- 2. Click on 'Update' button to save changes

#### Clear already saved data

1. Click on 'Clear' button to clear the saved data

Under Pradhan Mantri Krishi Sinchayee Yojana (WDC-PMKSY)

Department of Land Resources (DoLR)

Ministry of Rural Development, Govt. of India

## **Chapter 5.9 Micro-enterprises and Production Systems for SHG**



#### Add new Data

- 1. Fill information in all Mandatory (Compulsory) Fields on the form
- 2. Click on 'Save' button

#### Edit/Update already saved data

- 1. Make changes
- 2. Click on 'Update' button to save changes

## Clear already saved data

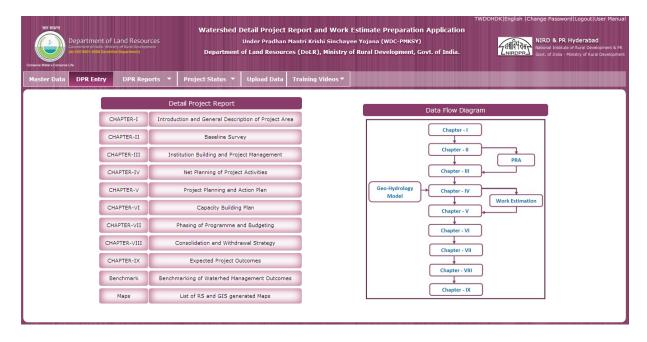
1. Click on 'Clear' button to clear the saved data

Under Pradhan Mantri Krishi Sinchayee Yojana (WDC-PMKSY)

Department of Land Resources (DoLR)

Ministry of Rural Development, Govt. of India

#### **Chapter 6. Capacity Building Plan**



To do the data entry PIA need to click on the Chapter 6 Capacity Building Plan

#### **Chapter 6.1 Capacity Building Activities**



#### Add new Data

- 1. Select the Program Name
- 2. Select Name of Institute
- 3. Click on 'ADD' button
- 4. Fill information in all Mandatory (Compulsory) Fields on the form
- 5. Click on 'Save' button

#### Edit/Update already saved data

1. Select Record

User Manual Version V1.0

84

## Watershed Detail Project Report Preparation Application for WDC-PMKSY

Under Pradhan Mantri Krishi Sinchayee Yojana (WDC-PMKSY)

Department of Land Resources (DoLR)

Ministry of Rural Development, Govt. of India

- 2. Click on 'Edit' button to open the record for Editing.
- 3. Make changes
- 4. Click on 'Update' button to save changes

#### Delete already saved data

- 1. Select entered Record
- 2. Click on 'Delete' button
- 3. Click on 'Ok' to confirm your action

#### **Chapter 6.2 Year Wise Training Program Conducted**



#### Add new Data

- 1. Select Year
- 2. Fill information in all Mandatory (Compulsory) Fields on the form
- 3. Click on 'Save' button

#### Edit/Update already saved data

- 3. Make changes
- 4. Click on 'Update' button to save changes

#### Clear already saved data

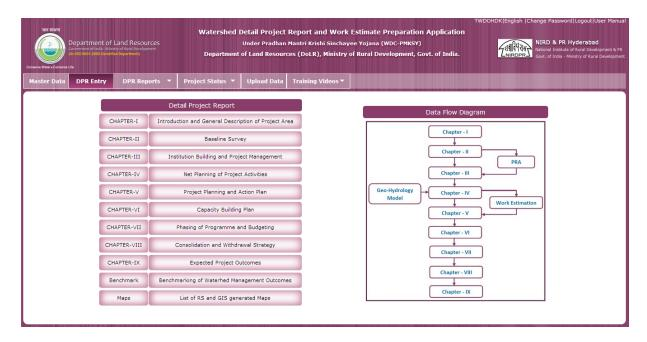
1. Click on 'Clear' button to clear the saved data

Under Pradhan Mantri Krishi Sinchayee Yojana (WDC-PMKSY)

Department of Land Resources (DoLR)

Ministry of Rural Development, Govt. of India

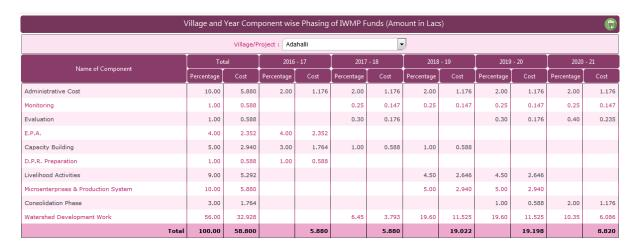
## **Chapter 7.Phasing of Programme and Budgeting**



PIA need to click on the Chapter 7 Phasing of Programme and Budgeting

#### Chapter 7.1 Village and Year Component wise Phasing of IWMP Funds (Amount in Lacs)

Here PIA is getting Village /Project year and component wise automatic phasing of IWMP funds as per DoLR guidelines.



## Chapter 7.1A Year and Treatment and Beneficiary wise planning of Watershed Activities.

Here, PIA has to select the activity wise beneficiary which is planned in Net Planning from the left side grid as shown in image. Means here PIA is able to do year wise phasing of activity and beneficiaries as per the DoLR guide lines.

Under Pradhan Mantri Krishi Sinchayee Yojana (WDC-PMKSY)

Department of Land Resources (DoLR)

Ministry of Rural Development, Govt. of India



#### Add Data

- 1. Select Category
- 2. Select activity name
- 3. Select planning year
- 4. Records get displays as per above selection
- 5. Select the records to add from the left table
- 6. Click on 'ADD' button

Note - The survey number wise net planning of activities will automatically display on screen (as per chapter no. 4.4, 4.5, 4.6, 4.7 and 4.8).


Chapter 7.2 Year and Treatment and Beneficiary wise planning of Soil and Moisture Conservation Activities

As per the phasing in chapter no. 7.1A it will come automatically.



#### **Chapter 7.3 Year and Treatment wise Water Harvesting Activities**

As per the phasing in chapter no. 7.1A it will come automatically.



# **Chapter 7.4 Year and Treatment wise Vegetative Cover Activities**

As per the phasing in chapter no. 7.1A it will come automatically.

Under Pradhan Mantri Krishi Sinchayee Yojana (WDC-PMKSY)

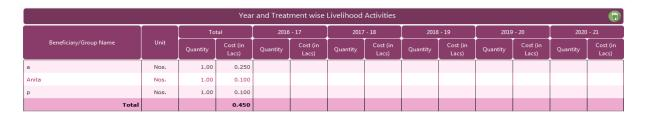
Department of Land Resources (DoLR)

Ministry of Rural Development, Govt. of India

	Year and Treatment wise Vegetative Cover Activities												
		Total		2016 - 17		2017 - 18		2018 - 19		2019 - 20		2020 - 21	
Activity Name	Unit	Quantity	Cost (in Lacs)	Quantity	Cost (in Lacs)	Quantity	Cost (in Lacs)	Quantity	Cost (in Lacs)	Quantity	Cost (in Lacs)	Quantity	Cost (in Lacs)
Bael	Nos.	3736.00	3.736										
Cashew- Chintamani-1	Nos.	1.00	0.001										
Total			3.737										

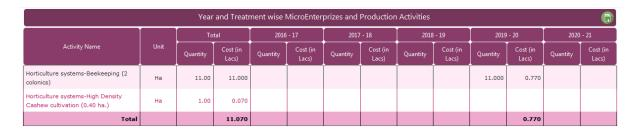
#### **Chapter 7.5 Year and Treatment wise Livelihood Activities**

As per the phasing in chapter no. 7.1A it will come automatically...



#### **Chapter 7.6 Year and Treatment wise Micro Enterprises and Production Activities**

As per the phasing in chapter no. 7.1A it will come automatically...



## **Chapter 7.7 Year and Treatment wise Capacity Building Activities**

As per the planning done in 6.1 and 6.2 this will come automatically.

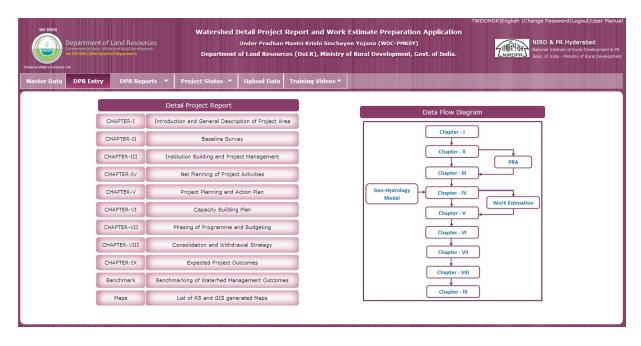


Under Pradhan Mantri Krishi Sinchayee Yojana (WDC-PMKSY)

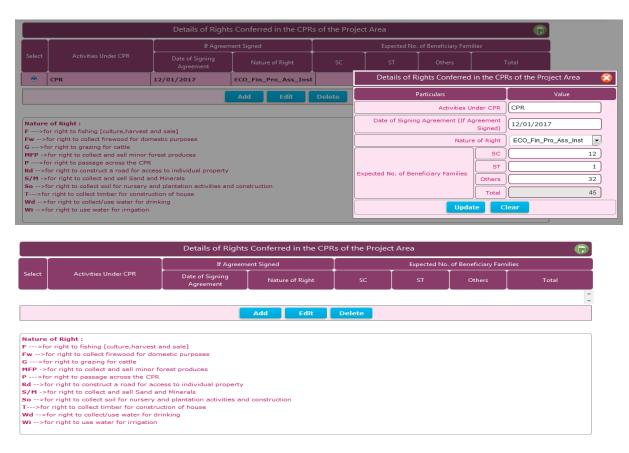
Department of Land Resources (DoLR)

Ministry of Rural Development, Govt. of India

## **Chapter 8. Consolidation & Withdrawal Strategy**



# Chapter 8.1 Details of Rights Conferred in the CPRs of the Project Area



# Add new Data

User Manual Version V1.0

#### Watershed Detail Project Report Preparation Application for WDC-PMKSY

Under Pradhan Mantri Krishi Sinchayee Yojana (WDC-PMKSY)

Department of Land Resources (DoLR)

Ministry of Rural Development, Govt. of India

- 1. Click on 'ADD' button
- 2. Fill information in all Mandatory (Compulsory) Fields on ADD window
- 3. Click on 'Save' button

#### Edit/Update already saved data

- 1. Select Record
- 2. Click on 'Edit' button to open the record for Editing.
- 3. Make changes in EDIT window
- 4. Click on 'Update' button to save changes

### Delete already saved data

- 1. Select entered Record
- 2. Click on 'Delete' button
- 3. Click on 'Yes' to confirm your action

## Chapter 8.2 Details of Activities in the CPRs of the Project Area



# Add new Data

- 1. Click on 'ADD' button
- 2. Fill information in all Mandatory (Compulsory) Fields on the form
- 3. Click on 'Save' button

#### Edit/Update already saved data

- 1. Select Record
- 2. Click on 'Edit' button to open the record for Editing.
- 3. Make changes in EDIT window
- 4. Click on 'Update' button to save changes

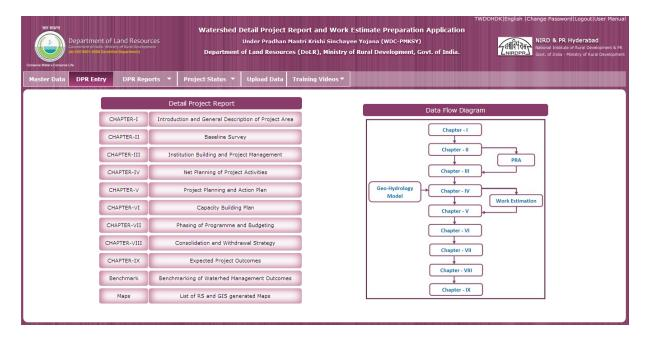
- 1. Select entered Record
- 2. Click on 'Delete' button
- 3. Click on 'Yes' to confirm your action

Under Pradhan Mantri Krishi Sinchayee Yojana (WDC-PMKSY)

Department of Land Resources (DoLR)

Ministry of Rural Development, Govt. of India

## **Chapter 9. Expected Project Outcomes**



**Chapter 9.1 Employment Generation** 



#### Add new Data

- 1. Fill information in all Mandatory (Compulsory) Fields on the form
- 2. Click on 'Save' button

#### Clear data

1. Click on 'Clear 'button to clear the Data

- 1. Click on 'Delete' button
- 2. Click on 'Yes' to confirm your action

Under Pradhan Mantri Krishi Sinchayee Yojana (WDC-PMKSY)

Department of Land Resources (DoLR)

Ministry of Rural Development, Govt. of India

## Chapter 9.2 Details of Seasonal Migration from Project Area: Expected Post-Project



#### Add new Data

- 1. Fill information in all Mandatory (Compulsory) Fields on the form
- 2. Click on 'Save' button

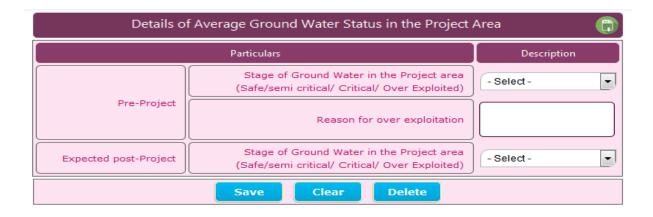
#### Clear data

1. Click on 'Clear' button to clear the Data

## Delete already saved data

- 1. Click on 'Delete' button
- 2. Click on 'Yes' to confirm your action

**Chapter 9.3 Details of Average Ground Water Status in the Project Area** 



# Add new Data

- 1. Fill information in all Mandatory (Compulsory) Fields on the form
- 2 Click on 'Save' button

#### Clear data

1. Click on 'Clear' button to clear the Data

# Delete already saved data

Designed & Developed By: C-GARD, NIRD & PR Hyderabad In collaboration: Center for Development of Advance Technology (CDAT) Pune.

#### Watershed Detail Project Report Preparation Application for WDC-PMKSY

Under Pradhan Mantri Krishi Sinchayee Yojana (WDC-PMKSY)

Department of Land Resources (DoLR)

Ministry of Rural Development, Govt. of India

- 1. Click on 'Delete' button
- 2. Click on 'Yes' to confirm your action

# **Chapter 9.4 Details of Average Ground Water table Depth in the Project Areas**



Note:- The data must be based on the average of Ground Water Table Depth collected by PIA with the help of concerned technical expert in the same sample of 10% of selected wells and bore wells in the villages in the watershed project area, during pre-project.

#### Add new Data

- 1. Fill information in all Mandatory (Compulsory) Fields on the form
- 2 Click on 'Save' button

#### Clear data

1. Click on 'Clear' button to clear the Data

#### Delete already saved data

- 1. Click on 'Delete' button
- 2. Click on 'Yes' to confirm your action

## **Chapter 9.5 Drinking Water Status**



## Add new Data

- 1. Fill information in all Mandatory (Compulsory) Fields on the form
- 2 Click on 'Save' button

#### Clear data

1. Click on 'Clear' button to clear the Data

## Watershed Detail Project Report Preparation Application for WDC-PMKSY

Under Pradhan Mantri Krishi Sinchayee Yojana (WDC-PMKSY)

Department of Land Resources (DoLR)

Ministry of Rural Development, Govt. of India

- 1. Click on 'Delete' button
- 2. Click on 'Yes' to confirm your action

# **Chapter 9.6 Water Use Efficiency**



#### Add new Data

- 1. Click on Add button
- 2. Fill information in all Mandatory (Compulsory) Fields on ADD window
- 3. Click on 'Save' button

### Edit/Update already saved data

- 1. Select the Record
- 2. Make changes in EDIT window
- 2. Click on 'Update' button to save changes

### Delete already saved data

- 1. Select entered Record
- 2. Click on 'Delete' button
- 3. Click on 'Yes' to confirm your action

#### Chapter 9.7 Kharip Crop-Area and Yield in the Project Areas



#### Add new Data

- 1. Fill information in all Mandatory (Compulsory) Fields on the form
- 2. Click on 'Save' button

#### Clear data

1. Click on 'Clear' button to clear the Data

## Watershed Detail Project Report Preparation Application for WDC-PMKSY

Under Pradhan Mantri Krishi Sinchayee Yojana (WDC-PMKSY)

Department of Land Resources (DoLR)

Ministry of Rural Development, Govt. of India

#### Delete already saved data

- 1. Click on 'Delete button'
- 2. Click on 'Yes' to confirm your action

### **Chapter 9.8 Rabi Crop-Area and Yield in the Project Areas**



#### Add new Data

- 1. Fill information in all Mandatory (Compulsory) Fields on the form
- 2. Click on 'Save' button

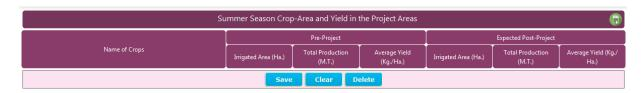
#### Clear data

1. Click on 'Clear' button to clear the Data

#### Delete already saved data

- 1. Click on 'Delete' button
- 2. Click on 'Yes' to confirm your action

### **Chapter 9.9 Summer Season Crop-Area and Yield in the Project Areas**



#### ❖ Add new Data

- 1. Fill information in all Mandatory (Compulsory) Fields on the form
- 2. Click on 'Save' button

#### Clear data

1. Click on 'Clear' button to clear the Data

- 1. Click on 'Delete' button
- 2. Click on 'Yes' to confirm your action

Under Pradhan Mantri Krishi Sinchayee Yojana (WDC-PMKSY)

Department of Land Resources (DoLR)

Ministry of Rural Development, Govt. of India

#### **Chapter 9.10 Perennial Season Crop-Area and Yield in the Project Areas**



#### Add new Data

- 1. Fill information in all Mandatory (Compulsory) Fields on the form
- 2. Click on 'Save' button

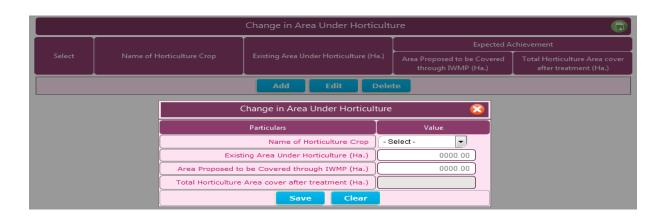
#### Clear data

1. Click on 'Clear' to clear the Data

#### Delete already saved data

- 1. Click on 'Delete' button
- 2. Click on 'Yes' to confirm your action

## **Chapter 9.11 Changes in Area under Horticulture**



#### Add new Data

- 1. Click on 'ADD' button
- 2. ADD window open
- 2. Fill information in all Mandatory (Compulsory) Fields on ADD window
- 3. Click on 'Save' button

## Edit/Update already saved data

- 1. Select Record
- 2. Click on 'Edit' button
- 3. Make changes in EDIT window

Designed & Developed By: C-GARD, NIRD & PR Hyderabad In collaboration: Center for Development of Advance Technology (CDAT) Pune.

## Watershed Detail Project Report Preparation Application for WDC-PMKSY

Under Pradhan Mantri Krishi Sinchayee Yojana (WDC-PMKSY)

Department of Land Resources (DoLR)

Ministry of Rural Development, Govt. of India

4. Click on 'Update' button to save changes

#### Delete already saved data

- 1. Select entered Record
- 2. Click on 'Delete' button
- 3. Click on 'Yes' to confirm your action

#### **Chapter 9.12 Change in Area under Fodder**



#### Add new Data

- 1. Fill information in all Mandatory (Compulsory) Fields on the form
- 2. Click on 'Save' button

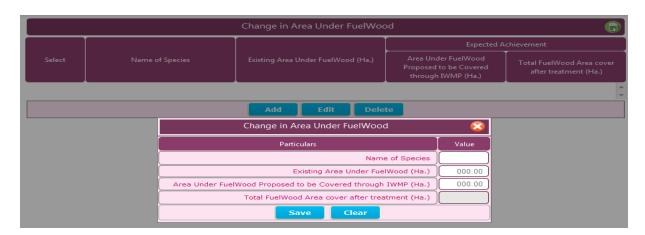
#### Clear data

1. Click on 'Clear' button to clear the Data

#### Delete already saved data

- 1. Click on 'Delete' button
- 2. Click on 'Yes' to confirm your action

#### Chapter 9.13 Change in Area under Fuel Wood



#### Add new Data

User Manual Version V1.0

Designed & Developed By: C-GARD, NIRD & PR Hyderabad
In collaboration: Center for Development of Advance Technology (CDAT) Pune.

# Watershed Detail Project Report Preparation Application for WDC-PMKSY

Under Pradhan Mantri Krishi Sinchayee Yojana (WDC-PMKSY)

Department of Land Resources (DoLR)

Ministry of Rural Development, Govt. of India

- 1. Click on 'ADD' button
- 2. ADD window open
- 2. Fill information in all Mandatory (Compulsory) Fields on ADD window
- 3. Click on 'Save' button

#### Edit/Update already saved data

- 1. Select Record
- 2. Click on 'Edit' button
- 3. Make changes in EDIT window
- 4. Click on 'Update' button to save changes

## Delete already saved data

- 1. Select entered Record
- 2. Click on 'Delete' button
- 3. Click on 'Yes' to confirm your action

# **Chapter 9.14 Details of Livestock in the Project Area**



#### Add new Data

- 1. Click on 'ADD' button
- 2. EDIT window open
- 2. Fill information in all Mandatory (Compulsory) Fields on EDIT window
- 3. Click on 'Save' button

#### Edit/Update already saved data

- 1. Select Record
- 2. Click on 'Edit' button
- 3. Make changes in EDIT window
- 4. Click on 'Update' button to save changes

- 1. Select entered Record
- 2. Click on 'Delete' button

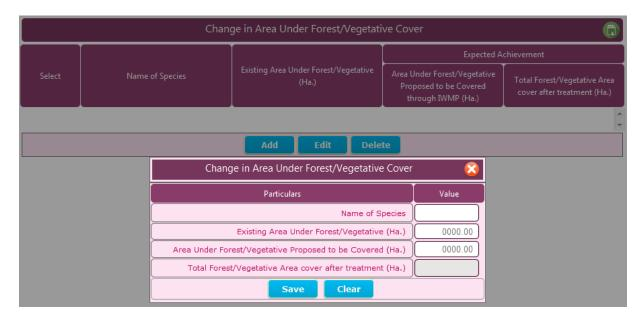
Under Pradhan Mantri Krishi Sinchayee Yojana (WDC-PMKSY)

Department of Land Resources (DoLR)

Ministry of Rural Development, Govt. of India

3. Click on 'Yes' to confirm your action

# **Chapter 9.15 Change in Area under Forest/Vegetative Cover**



#### Add new Data

- 1. Click on 'ADD' button
- 2. ADD window open
- 2. Fill information in all Mandatory (Compulsory) Fields on EDIT window
- 3. Click on 'Save' button

## Edit/Update already saved data

- 1. Select Record
- 2. Click on 'Edit' button
- 3. Make changes in EDIT window
- 4. Click on 'Update' button to save changes

- 1. Select entered Record
- 2. Click on 'Delete' button
- 3. Click on 'Yes' to confirm your action

Under Pradhan Mantri Krishi Sinchayee Yojana (WDC-PMKSY)

Department of Land Resources (DoLR)

Ministry of Rural Development, Govt. of India

# **Chapter 9.16 Backward-Forward Linkage**

Ту	pe of Marketing Facility	Pre-Project (No.)	Post-Project (No.
	Seed Certification	00000	00000
	Seed Supply System	00000	00000
	Fertilizer Supply System	00000	00000
	Pesticide Supply System	00000	00000
	Credit Institutions	00000	00000
	Water Supply	00000	00000
Backward Linkage	Extension Services	00000	00000
	Nurseries	00000	00000
	Tools/Machinery Suppliers	00000	00000
	Price Support System	00000	00000
	Labour	00000	00000
	Any Other (Please Specify)	00000	00000
	Harvesting/Threshing Machinery	00000	00000
	Storage(including Cold Storage)	00000	00000
	Road Network	00000	00000
	Transport Facility	00000	00000
Forward Linkage	Markets/Mandais	00000	00000
	Agro and Other Industries	00000	00000
	Milk and Other Collection Centers	00000	00000
	Labour	00000	00000
	Any Other (Please Specify)	00000	00000

#### Add new Data

- 1. Fill information in all Mandatory (Compulsory) Fields on the form
- 2. Click on 'Save' button

# Clear data

1. Click on 'Clear' button to clear the Data

- 1. Click on 'Delete' button
- 2. Click on 'Yes' to confirm your action

# Watershed Detail Project Report Preparation Application for WDC-PMKSY

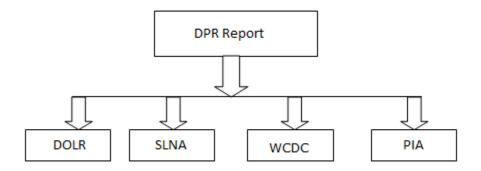
Under Pradhan Mantri Krishi Sinchayee Yojana (WDC-PMKSY)

Department of Land Resources (DoLR)

Ministry of Rural Development, Govt. of India

## **6.4 Download Report**

## 6.4.1 DPR Report



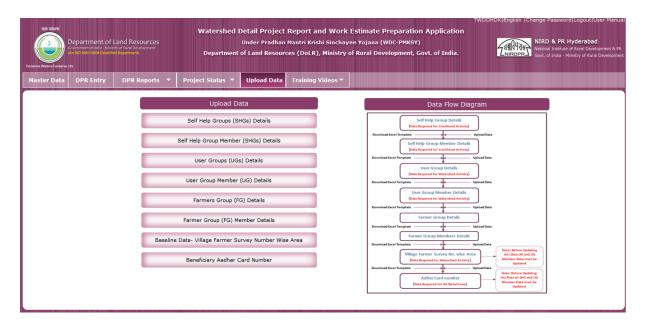
- DPR chapter wise individual Reports are available to download.
- DoLR can view any state's DPR Reports.
- SLNA can only view their respective state DPR Reports.
- WCDC can view its respective district DPR Reports.
- PIA can view only assigned Watershed project DPR Reports.

Under Pradhan Mantri Krishi Sinchayee Yojana (WDC-PMKSY)

Department of Land Resources (DoLR)

Ministry of Rural Development, Govt. of India

#### 6.5 Upload Data



#### 6.5.1 Self Help Group (SHG) Data Upload

# Template:

SI No.	Village	Self Help Group Name	Grade	Group Formation Date

<sup>\*</sup>Template Field Description

- 1 Sl. No.: Field is used for sequential listing.
- 2. Self Help Group Name: Name of Self Help Group belongs in Village.
- 3. Grade: This is Grade of Self Help Group.
- 4. Village: This is village name.
- 5. Group Formation Date: Group formation date of the SHG group.

Under Pradhan Mantri Krishi Sinchayee Yojana (WDC-PMKSY)

Department of Land Resources (DoLR)

Ministry of Rural Development, Govt. of India



#### Note:

- Village is mandatory.
- Self Help Group Name is mandatory and should be Unique.
- Grade is mandatory and should be 'A','B', or 'C'.
- Group Formation Date should be in DD-MMM-YY format for e.g. 18-Jan-15



To upload the data need to follows following steps:

- 1. User needs to download the template file. Go to the Template Tab. Click Download Template.
- 2. Fill the data into the template file
- 3. Go to the Self Help Group (SHG) tab. Select / Browse the file to validate. Click Validate.
- 4. After successful validation, click Verify.
- 5. After successful complication of verification, click Final Upload

# 6.5.2 Self Help Group Member (SHG) Details

#### Template:

SI No.	Village	Self Help Group Name	Name of Member	Father/Husband Name	Gender	Landholding Category	Caste Category	BPL

#### Watershed Detail Project Report Preparation Application for WDC-PMKSY

Under Pradhan Mantri Krishi Sinchayee Yojana (WDC-PMKSY)

Department of Land Resources (DoLR)

Ministry of Rural Development, Govt. of India

- \*Template Field Description
- 1.Sl No: Field is used for sequential listing.
- 2. Self Help Group Name: Field used for inserting SHG name in the village.
- 3. Village: This field is used to enter village name.
- 4. Name of Member: This is used enter Name of members for SHG group.
- 5. Father/Husband Name: Field is used to enter Father/Husband name of Member of SHG.
- 6. Gender: Field used to define the Gender of Member.
- 7. Landholding Category: Field is used to enter type of farmer (Large, Marginal or Small) of member.
- 8. Caste Category: Field is used to enter caste of the member.
- 9. BPL: Field is used to define whether member belongs to BPL (Below Poverty Line) or not.



#### Note:

- > Villages, Self Help Group Name, Name of Member and Father/Husband Name are mandatory.
- Gender is mandatory. Should be 'Male' or 'Female'
- Landholding Category is mandatory. Should be 'Landless Farmer' or 'Large Farmer' or 'Marginal Farmer' or 'Small Farmer' or 'Others'
- > Caste Category is mandatory. Should be 'SC' or 'ST' or 'Minorities' or 'Other'
- BPL is mandatory. Should be 'Yes' or 'No' or '-'



To upload the data need to follows following steps:

- 1. User needs to download the template file. Go to the Template Tab. Click Download Template.
- 2. Fill the data into the template file

## Watershed Detail Project Report Preparation Application for WDC-PMKSY

Under Pradhan Mantri Krishi Sinchayee Yojana (WDC-PMKSY)

Department of Land Resources (DoLR)

Ministry of Rural Development, Govt. of India

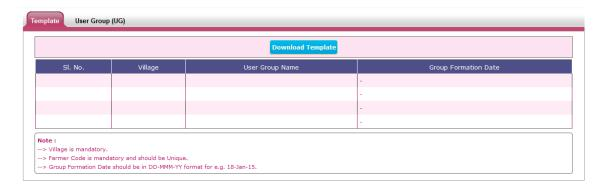
- 3. Go to the Self Help Group Member tab. Select / Browse the file to validate. Click Validate.
- 4. After successful validation, click Verify.
- 5. After successful complication of verification, click Final Upload

## 6.5.3 User Groups (UGs) Details

#### Template:

SI No.	Village	User Group Name	Group Formation Date

- \*Template Field Description
- 1. SI No: Field is used for sequential listing.
- 2. User Group Name: Field used for inserting UG name in the village.
- 3. Grade: This field is used for grade.
- 4. Village: This field is used to enter village name.
- 5. Group Formation Date: Field is used for entering formation date of the UG group.



#### Note:

- Village is mandatory.
- User Group Name is mandatory and should be Unique.
- > Group Formation Date should be in DD-MMM-YY format for e.g. 18-Jan-15

#### Watershed Detail Project Report Preparation Application for WDC-PMKSY

Under Pradhan Mantri Krishi Sinchayee Yojana (WDC-PMKSY)

Department of Land Resources (DoLR)

Ministry of Rural Development, Govt. of India



To upload the data need to follows following steps:

- 1. User needs to download the template file. Go to the Template Tab. Click Download Template.
- 2. Fill the data into the template file
- 3. Go to the User Group tab. Select / Browse the file to validate. Click Validate.
- 4. After successful validation, click Verify.
- 5. After successful complication of verification, click Final Upload

#### 6.5.4 User Groups (UGs) Member Details

#### Template:

SI No	o. Village	User Group Name	Name of Farmer	Father/Husband Name	Farmer Code	Gender	Landholding Category	Caste Category	BPL

#### \*Template Field Description

- 1 SI No: Field is used for sequential listing.
- 2. User Group Name: Field used for inserting UG name in the village.
- 3. Village: This field is used to enter village name.
- 4. Name of Member: This is used enter Name of members for UG group.
- 5. Father/Husband Name: Field is used to enter Father/Husband name of Member of UG.
- 6. Gender: Field used to define the Gender of Member.
- 7. Farmer Code: This is used for unique number for the farmer
- 8. Landholding Category: Field is used to enter type of farmer (Large, Marginal or Small) of member.
- 9. Caste Category: Field is used to enter caste of the member.
- 10. BPL: Field is used to define whether member belongs to BPL (Below Poverty Line) or not.

## Watershed Detail Project Report Preparation Application for WDC-PMKSY

Under Pradhan Mantri Krishi Sinchayee Yojana (WDC-PMKSY)

Department of Land Resources (DoLR)

Ministry of Rural Development, Govt. of India



#### Note:

- ➤ Villages, User Group Name, Name of Farmer, and Father/Husband Name are mandatory.
- Farmer Code is mandatory and should be Unique.
- Gender is mandatory. Should be 'Male' or 'Female'
- Landholding Category is mandatory. Should be 'Landless Farmer' or 'Large Farmer' or 'Marginal Farmer' or 'Small Farmer' or 'Others'
- Caste Category is mandatory. Should be 'SC' or 'ST' or 'Minorities' or 'Other'
- BPL is mandatory. Should be 'Yes' or 'No' or '-'



To upload the data need to follows following steps:

- 1. User needs to download the template file. Go to the Template Tab. Click Download Template.
- 2. Fill the data into the template file
- 3. Go to the User Group tab. Select / Browse the file to validate. Click Validate.
- 4. After successful validation, click Verify.
- 5. After successful complication of verification, click Final Upload

# 6.5.5 Farmers Group (FG) Details

User Manual Version V1.0

#### Template:

SI No.	Village	Farmer Group Name	Group Formation Date
			_
		Designed & Daveloned Rv : C-GARD_NIRD & PR Hyderaha	d

In collaboration: Center for Development of Advance Technology (CDAT) Pune.

#### Watershed Detail Project Report Preparation Application for WDC-PMKSY

Under Pradhan Mantri Krishi Sinchayee Yojana (WDC-PMKSY)

Department of Land Resources (DoLR)

Ministry of Rural Development, Govt. of India

- \*Template Field Description
- 1. SI No: Field is used for sequential listing.
- 2. Farmer Group Name: Field used for inserting Farmer Group Name in the village.
- 3. Grade: This field is used for grade.
- 4. Village: This field is used to enter village name.
- 5. Group Formation Date: Field is used for entering formation date of the UG group.

#### Note:

- Village is mandatory.
- Farmer Group Name is mandatory and should be Unique.
- Group Formation Date should be in DD-MMM-YY format for e.g. 18-Jan-15



To upload the data need to follows following steps:

- 1. User needs to download the template file. Go to the Template Tab. Click Download Template.
- 2. Fill the data into the template file
- 3. Go to the Farmer Group tab. Select / Browse the file to validate. Click Validate.
- 4. After successful validation, click Verify.
- 5. After successful complication of verification, click Final Upload

## 6.5.6 Farmers Group (FG) Member Details

#### Template:

SI No.	Village	Farmer Group Name	Name of Member	Father/Husband Name	Gender	Landholding Category	Caste Category	BPL

<sup>\*</sup>Template Field Description

1 SI No: Field is used for sequential listing.


#### Watershed Detail Project Report Preparation Application for WDC-PMKSY

Under Pradhan Mantri Krishi Sinchayee Yojana (WDC-PMKSY)

Department of Land Resources (DoLR)

Ministry of Rural Development, Govt. of India

- 2. Farmer Group Name: Field used for inserting FG member name in the village.
- 3. Village: This field is used to enter village name.
- 4. Name of Member: This is used enter Name of members for UG group.
- Father/Husband Name: Field is used to enter Father/Husband name of Member of UG.
- 6. Gender: Field used to define the Gender of Member.
- 7. Landholding Category: Field is used to enter type of farmer (Large, Marginal or Small) of member.
- 8. Caste Category: Field is used to enter caste of the member.
- 9. BPL: Field is used to define whether member belongs to BPL (Below Poverty Line) or not.



#### Note:

- Villages, Farmer Group Name, Name of Member, Father/Husband Name are mandatory.
- Gender is mandatory. Should be 'Male' or 'Female'
- Landholding Category is mandatory. Should be 'Landless Farmer' or 'Large Farmer' or 'Marginal Farmer' or 'Small Farmer' or 'Others'
- Caste Category is mandatory. Should be 'SC' or 'ST' or 'Minorities' or 'Other'
- BPL is mandatory. Should be 'Yes' or 'No' or '-'



To upload the data need to follows following steps:

- 1. User needs to download the template file. Go to the Template Tab. Click Download Template.
- 2. Fill the data into the template file
- 3. Go to the Farmer Group Member Details tab. Select / Browse the file to validate. Click Validate.
- 4. After successful validation, click Verify.
- 5. After successful complication of verification, click Final Upload

Under Pradhan Mantri Krishi Sinchayee Yojana (WDC-PMKSY)

Department of Land Resources (DoLR)

Ministry of Rural Development, Govt. of India

#### 6.5.7 Baseline Data - Farmer wise Survey Number

#### Template:

SI No.	Village	Name of Farmer	Farmer Code	Survey Number	Area (Ha.)

- \*Template Field Description
- 1. SI No: Field is used for sequential listing.
- 2. Name of Farmer: Field used for inserting Name of Farmer in the village.
- 3. Farmer Code: This is used for unique number for the farmer
- 4. Survey Number: This is used for Survey Number of the farmer in the village.
- 5. Area (Ha.): This is used for inserting the Area (Ha.) of the farmer.
- 6. Village: This is used for the inserting the village name.



#### Note:

- ➤ Villages, Name of Farmer, Farmer Code are mandatory.
- Survey Number is mandatory and should not contain comma.
- Area is mandatory and should be in Hectare.



To upload the data need to follows following steps:

1. User needs to download the template file. Go to the Template Tab. Click Download Template.

#### Watershed Detail Project Report Preparation Application for WDC-PMKSY

Under Pradhan Mantri Krishi Sinchayee Yojana (WDC-PMKSY)

Department of Land Resources (DoLR)

Ministry of Rural Development, Govt. of India

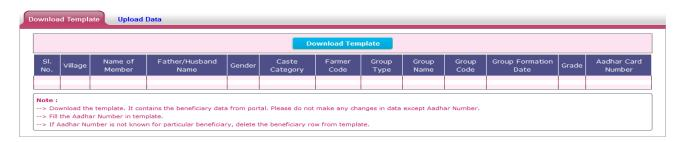
- 2. Fill the data into the template file
- 3. Go to the Farmer wise Survey Number tab. Select / Browse the file to validate. Click Validate.
- 4. After successful validation, click Verify.
- 5. After successful complication of verification, click Final Upload

#### 6.5.8 Upload Adhar Card Number

Template:

SI No.	Village	Name of Member	Father/Husband Name	Gender	Caste Category	Farmer Code	Group Type	Group Name	Group Code	Grade	Aadhar Card Number

- \*Template Field Description
- 1.SI No: Field is used for sequential listing.
- 2. Village: This is used for the inserting the village name.
- 3. Name of Farmer: Field used for inserting Name of Farmer in the village.
- 4. Father/Husband Name: Field is used to enter Father/Husband name of Member of UG.
- 5. Gender: Field used to define the Gender of Member.
- 6. Caste Category: Field is used to enter caste of the member.
- 7. Farmer Code: This is used for unique number for the farmer
- 8. Group Type: This is used for inserting the Group Type.
- 9. Group Name: This is used for inserting the Group Name.
- 10. Group Code: This is used for inserting the Group Code.
- 11. Grade: This is Grade of Self Help Group.
- 12. Aadhar Card Number: This is used for inserting the Aadhar Card Number.



## Watershed Detail Project Report Preparation Application for WDC-PMKSY

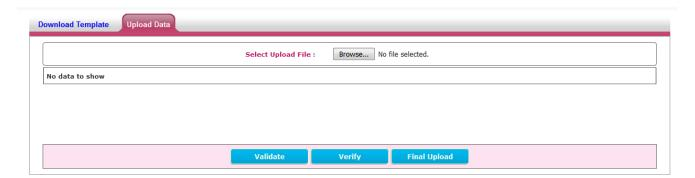
Under Pradhan Mantri Krishi Sinchayee Yojana (WDC-PMKSY)

Department of Land Resources (DoLR)

Ministry of Rural Development, Govt. of India

#### Note:

- ➤ Villages, Farmer Group Name, Name of Member, Father/Husband Name are mandatory.
- Gender is mandatory. Should be 'Male' or 'Female'
- Caste Category is mandatory. Should be 'SC' or 'ST' or 'Minorities' or 'Other'
- Aadhar Card Number is mandatory.



To upload the data need to follows following steps:

- 1. User needs to download the template file. Go to the Template Tab. Click Download Template.
- 2. Fill the data into the template file
- 3. Go to the Upload Adhar Card Number. Select / Browse the file to validate. Click Validate.
- 4. After successful validation, click Verify.
- 5. After successful complication of verification, click Final Upload

# Watershed Detail Project Report Preparation Application for WDC-PMKSY

Under Pradhan Mantri Krishi Sinchayee Yojana (WDC-PMKSY)
Department of Land Resources (DoLR)
Ministry of Rural Development, Govt. of India

# 7. Annexure-I List of Acronyms & Abbreviation

Acronyms & Abbreviation	Description
DPR	Detail Project Report
SOR	Schedule of Rate
IWMP	Integrated Watershed Management Program
DoLR	Department of Land and Resources
SLNA	State Level Nodal Agency
DWDU	District Watershed Development Unit
WCDC	Watershed cell-cum Data Centre
PIA	Project Implementing Agency
GP	Gram Panchayat
WC	Watershed Committee
WDT	Watershed Development Team
FG	Farmer Group
UG	User Group
SHG	Self Help Group
GO	Government Organization
NGO	Non-Government Organization